Transport for London Advertising spend

	2019 to date Post Reconcilation	2019 to date Pre Reconcilation	2018/19	2017/18	2016/17	2015/16	2014/15	2013/14	2012/13	2011/12	2010/11	2009/10	2008/09	2007/08
Total	#REF!	#REF!	#REF!	#REF!	#REF!	#REF!	#REF!	#REF!	#REF!	#REF!	#REF!	#REF!	#REF!	#REF!

			May	2016	Jun	e	July		Aug	ust	Ser	ptember	Oct	ober	Nov	/ember	Dec	ember	Jar	nuary	Febru	uary	Marc	h	Tot	als by year
Media	<u> </u>								- 0											<u> </u>		,				,,,,,,,,,,,,,,,,,,,,,,,,,,,,,,,,,,,,,,,
Cinema			£	-	£	-	£	68,113.79	£	-	£	-	£	68,113.79	£	-	£	-	£	-	£	-	£	-	£	136,227.58
Posters			£	24,141.17	£	117,400.16	£	193,382.90	£	230,019.29	£	195,275.81	£	281,847.40	£	181,821.54	£	63,615.67	£	164,135.10	£	399,864.87	£	282,993.34	£	2,134,497.25
Radio			£	60,334.10	£	153,141.38	£	141,214.42	£	206,245.13	£	109,173.13	£	178,207.22	£	258,168.81	£	186,104.02	£	194,582.62	£	206,645.50	£	262,678.92	£	1,956,495.25
Totals by month			£	84,475.27	£	270,541.54	£	402,711.11	£	436,264.42	£	304,448.94	£	528,168.41	£	439,990.35	£	249,719.69	£	358,717.72	£	606,510.37	£	545,672.26	£	4,227,220.08
TfL spend April																										
	April	2017	May		Jun	e	July		Aug	ust	Sep	ptember	Oct	ober	Nov	/ember	Dec	ember	Jar	nuary	Febru	ıary	Marc	h	Tot	als by year
Media																										
Cinema	£	-	£	-	£	-	£	-	£	-	£	-	£	-	£	-	£	-	£	-	£	-	£	-	£	-
Posters	£	28,674.49	£	13,273.65	£	79,641.90	£	179,459.73	£	93,060.85	£	108,519.55	£	200,092.35	£	205,565.24	£	292,423.41	£	578,135.53	£	264,165.03	£	137,038.48	£	2,180,050.22
Radio	_	27 644 40	£	44,230.99	£	103,168.49	f	137,538.04	£	113,463.97	£	132,518.55	£	132,804.08	£	163,245.77	£	178,627.97	£	167,110.37	f	286,785.57	£	268,131.55	£	1,755,266.45
Naulu	Ĺ	27,641.10	L	44,230.33	L	105,106.49	_	137,330.04		113,403.37	_	102,010.00				,		176,027.97	L	107,110.37	-			200,101.00	L	2): 00)200: 10
	£	56,315.59	£	<b>57,504.64</b>	£	182,810.39	£	316,997.77	£	206,524.82	£	241,038.09	£	332,896.43	£	368,811.02	£		£	745,245.90		550,950.60	£		£	
Totals by month  TfL spend April	l	56,315.59			£		£		£		£			332,896.43	£	,	£		£				£	,	£	
Totals by month  TfL spend April	l	<i>56,315.59</i> -March 201			£	182,810.39	£	316,997.77	£	206,524.82	£	241,038.09	£	332,896.43	£	368,811.02	£	471,051.39				550,950.60	£	405,170.04		
Totals by month  TfL spend April	2018	<i>56,315.59</i> -March 201	9		£	182,810.39		316,997.77	£	206,524.82	£	241,038.09	£	,	£	368,811.02	£	471,051.39		745,245.90	£	550,950.60	£	405,170.04		3,935,316.67
Totals by month  TfL spend April  Media	2018	<i>56,315.59</i> -March 201	9		£ Jun	182,810.39		316,997.77	£	206,524.82	£ Ser	241,038.09	£	,	£ Nov	368,811.02	£	471,051.39		745,245.90	£	550,950.60	£	405,170.04		3,935,316.67
Totals by month  TfL spend April  Media  Cinema	2018- April	<i>56,315.59</i> -March 201	9		Jun £	182,810.39		316,997.77	£ Aug	206,524.82	Sep £	241,038.09	£	,	Nov	368,811.02	f f	471,051.39		745,245.90	£	550,950.60	£ Marc	405,170.04 h		3,935,316.67
Totals by month  TfL spend April	2018- April	56,315.59 -March 201 2018	9	57,504.64	£	182,810.39 e		316,997.77	£ Aug	206,524.82 rust	Sep f f	241,038.09 ptember	£	ober	Nov f f	368,811.02 vember	f f f f	471,051.39 ember		745,245.90 nuary	febru	550,950.60 uary	Marc £ £ £	405,170.04 h	Tot £	3,935,316.67 als by year -

TfL spend April	2019	9-Jan 2020																								
	Apri	l 2019	May		June	е	July		Aug	ust	Sep	tember	Oct	ober	Nov	ember/	Dec	ember	Jan	uary	Febru	uary	March	Tota	als b	y year
Media																										
Cinema	£	-	£	-	£	-	£	-	£	-	£	105,098.69	£	-	£	98,688.39	£	98,688.39	£	96,715.27				£	39	99,190.74
Posters	£	72,862.54	£	30,630.60	£	280,064.08	£	171,316.95	£	153,844.53	£	265,470.31	£	67,944.94	£	92,233.96	£	100,138.66	£	103,736.48				£	1,33	8,243.05
Radio	£	41,816.17	£	20,529.03	£	27,654.45	£	100,708.70	£	52,943.41	£	14,035.98	£	63,451.21	£	127,204.03	£	12,369.07	£	-				£	46	60,712.04
Totals by month	£	114,678.71	£	51,159.63	£	307,718.53	£	272,025.64	£	206,787.94	£	384,604.98	£	131,396.14	£	318,126.38	£	211,196.12	£	200,451.75				£	2,1	98,145.83

Casualty Severity	Local Autority Name	type (Vehicle)	No Further Action	Prosecuted	Retraining Course	Still Under Investigation
Fatal	Barking and Dagenham	car			<u> </u>	1
	Brent	car				1
	Bromley	car		1		
	Ealing	car		1		
	Harrow	car				1
	Hounslow	bikeUnknown				1
		cycle	1			
		other				1
	Lambeth	car		1		
	Lewisham	cycle		1		
		superbike				1
	Sutton	other	1			
Fatal Total			2	4		6
Serious	Barking and Dagenham	bikeUnknown	1			
		bus	1			
		car	9	3		3
		cycle	4			1
		moped				1
		scooter	2			
		superbike		1		
	Barnet	bikeUnknown	1			
		bus	1			
		car	8	3		2
		cycle	5			
		minicab	1			
		moped	1			1
		other	3			
		scooter	2			1
		superbike	2			1
		taxi	1	1		
	Bexley	car	7			1
	<u> </u>	cycle	1			
		moped	1			
		other	1			
		scooter	1			
	Brent	bikeUnknown	1			
		car	16	1		1
		cycle	3			1
		scooter	3	4		
	Bromley	bikeUnknown	1			
	·	car	6	1		
		cycle	2	2		

	goods	1			
	goodsSmall	1			
	motorbike	1	1		1
	superbike		1		
Camden	bikeUnknown	1			
	car	4	1	2	2
	cycle	10			1
	mobility	1			
	motorbike			1	
	rickshaw	1			
	superbike	1			
Croydon	bus	1			
	car	16			4
	cycle	5	1		
	goodsSmall	2			
	moped	1			
	scooter	1			
	superbike	2	1		
	taxi	2			
	(blank)				1
Ealing	car	8	5		2
	coach	1	1		
	cycle	5			2
	goodsSmall	2			1
	minicab				1
	scooter	2	1		
	taxi	1			
	(blank)				1
Enfield	car	17	3		3
	cycle	5	1		
	goodsSmall	1	1		2
	other				1
	scooter	3			1
	superbike		2		
	taxi	1			
Greenwich	bus	1			
	car	8		1	1
	cycle	7			1
	motorbike				1
	other	1			
	scooter	1			
	superbike	2			
Hackney	bikeUnknown	1			
	bus	1	2	1	

	car	8	4		4
	cycle	13	5		
	goodsSmall	13	2		
	moped	1			
	motorbike	1			
	other	2			
	scooter	3			1
	taxi	2	1		
Hammersmith and Fulham	bikeUnknown	1	_		1
riammersmen and ramam	car	3			1
	cycle	10			
	goodsSmall	10	1		
	moped	1			
	motorbike	1	1		
	scooter	3	1		
	superbike	1			
Haringey	bikeUnknown	_			1
	car	6	4		2
	cycle	6	1		
	goodsSmall	1			
	moped	1			
	scooter	3			2
Harrow	car	3	1		1
	cycle		1		
	moped	1			
	scooter	1	1		
Havering	car	4	3		
_	cycle		1		
	goodsUnknown	1			
	scooter		1		
	superbike				1
Hillingdon	car	7	4	1	2
	cycle	5			1
	goodsSmall	1			
	other	1			
	scooter		1		1
	superbike		1		
Hounslow	bikeUnknown	1			1
	car	6			2
	cycle	3			1
	scooter	2			
	superbike	1			
Islington	bikeUnknown				1
	car	8			1

	cycle	14	1		1
	other	1			
	scooter	5	2		1
	superbike	1			
Kensington and Chelsea	bikeUnknown	1			
	car	3	1		
	cycle	4	2		
	goodsUnknown	1			
	minicab		1	1	1
	motorbike		1		
	other	1			
	scooter	1			
	superbike	1			
Kingston upon Thames	bikeUnknown				1
	car	2			
	cycle	4	2		1
	other	1			
	scooter	1			1
	superbike	1			
Lambeth	bikeUnknown	1			
	car	10			2
	cycle	18	2		3
	hireCycle	1		1	
	moped				1
	scooter	5			1
	superbike	3	1		
	taxi	1			
	(blank)				1
Lewisham	car	8	1		2
	cycle	6			
	eBike		1		
	goodsSmall	1			
	scooter				1
	superbike	1			
	taxi				1
Merton	car		2		
	cycle	1	2		
	other	1			
	scooter	1			
Newham	bus	1			
	car	8	3		2
	cycle	3	1		
	goodsSmall	1			1
	motorbike		1		

	scooter	1			
	superbike	1			
Redbridge	car	13	7		2
	cycle	3	1		
	moped	1			
	other				1
	scooter	1			
	taxi				1
Richmond upon Thames	bus			1	
	car	1	1		
	cycle	8			1
	goodsSmall	1			
	minicab	1			
	scooter	1			
	superbike	1			
Southwark	car	4	1		
	cycle	11	1		3
	goodsSmall	2			
	minicab	1			
	moped	1	1		
	motorbike	2			
	other	2			
	scooter	5			
	superbike		1		
	taxi	1			
Sutton	car	2			
	cycle	1	1		
	minibus	1			
Tower Hamlets	bus				1
	car	8	2		2
	cycle	12			1
	goodsSmall				2
	moped	2	1		
	motorbike		1		
	other	2			
	scooter	5	2		1
	taxi				1
Waltham Forest	car	5	1		2
	coach	1			
	cycle	9			1
	goodsSmall	1			
	minicab	1			1
	motorbike	1			
	other				1

			4	2		
		scooter	1	3		
	Wandsworth	bikeUnknown	3			
		bus	1			
		car	8	3		1
		cycle	11		1	1
		goodsSmall	1			
		moped	2			
		motorbike	1			
		other	1			
		scooter	5			1
	Westminster	bikeUnknown	1			
		bus	3			
		car	9	3		3
		coach	1			
		cycle	13	2		
		goodsSmall	2			
		hireCycle		1		
		minicab	1			
		motorbike	1			
		other	1			
		scooter	4	2		1
		superbike	1			
		taxi	5			
erious Total			618	130	10	112
ight	Aviation Policing	car	5			
		minicab	1			
			1			
	Barking and Dagenham		4	1		2
	Barking and Dagenham	bus				2 14
	Barking and Dagenham	bus car	4 94	1 19 2		2 14 2
	Barking and Dagenham	bus car cycle	4 94 15	19		14
	Barking and Dagenham	bus car cycle goods	4 94	19 2		14
	Barking and Dagenham	bus car cycle goods goodsLarge	4 94 15 1	19		14 2
	Barking and Dagenham	bus car cycle goods goodsLarge goodsSmall	4 94 15 1	19 2		14
	Barking and Dagenham	bus car cycle goods goodsLarge goodsSmall goodsUnknown	4 94 15 1 9	19 2		14 2
	Barking and Dagenham	bus car cycle goods goodsLarge goodsSmall goodsUnknown minicab	4 94 15 1 9 1	19 2		14 2
	Barking and Dagenham	bus car cycle goods goodsLarge goodsSmall goodsUnknown minicab mobility	4 94 15 1 9 1 1	19 2		14 2
	Barking and Dagenham	bus car cycle goods goodsLarge goodsSmall goodsUnknown minicab mobility moped	4 94 15 1 9 1 1 1	19 2		14 2
	Barking and Dagenham	bus car cycle goods goodsLarge goodsSmall goodsUnknown minicab mobility moped other	4 94 15 1 9 1 1 1 1	19 2 1		14 2 1
	Barking and Dagenham	bus car cycle goods goodsLarge goodsSmall goodsUnknown minicab mobility moped other scooter	4 94 15 1 9 1 1 1 1 4 7	19 2		14 2
	Barking and Dagenham	bus car cycle goods goodsLarge goodsSmall goodsUnknown minicab mobility moped other scooter superbike	4 94 15 1 9 1 1 1 1 4 7	19 2 1		14 2 1
	Barking and Dagenham	bus car cycle goods goodsLarge goodsSmall goodsUnknown minicab mobility moped other scooter superbike taxi	4 94 15 1 9 1 1 1 1 4 7 2	19 2 1		14 2 1
		bus car cycle goods goodsLarge goodsSmall goodsUnknown minicab mobility moped other scooter superbike taxi (blank)	4 94 15 1 9 1 1 1 1 4 7 2 4	19 2 1		14 2 1
	Barking and Dagenham  Barnet	bus car cycle goods goodsLarge goodsSmall goodsUnknown minicab mobility moped other scooter superbike taxi (blank) bikeUnknown	4 94 15 1 9 1 1 1 1 4 7 2 4 1	19 2 1		14 2 1
		bus car cycle goods goodsLarge goodsSmall goodsUnknown minicab mobility moped other scooter superbike taxi (blank)	4 94 15 1 9 1 1 1 1 4 7 2 4	19 2 1	1	14 2 1

	coach		1		
	cycle	8	2	1	
	goods	1			
	goodsSmall	3		1	1
	goodsUnknown	2			
	minicab				1
	moped	1			
	motorbike	3	1		
	other	2	1		
	scooter	20	3		
	superbike	5			
	taxi	3			
	(blank)				1
Bexley	bus	4			
,	car	60	12		4
	coach	1			
	cycle	9			
	goodsSmall	3			
	moped	2			
	other	5			
	scooter	3	1		3
	superbike	2	-		
	taxi	1			
Brent	bikeUnknown	2			
Dient	bus	5	1		
	car	96	28	1	8
	coach	2	28	1	0
	cycle	21	4		2
			4		2
	goodsSmall	5			
	minicab	2	1		
	moped	4	1	1	
	motorbike	1			
	other	2	1		1
	scooter	28	8		
	superbike	6	1		
	taxi	4	1		1
Bromley	bikeUnknown	3			
	car	82	15		11
	cycle	20	2	1	
	moped	2			
	motorbike	3	1		
	other	3			
	scooter	6	1	2	
	superbike	2		1	

	taxi	3	1		
Camden	bikeUnknown	1			
	bus	1	1		
	car	40	13	2	4
	coach		1		
	cycle	63	8	4	
	goodsSmall	6	3		
	goodsUnknown	1			
	hireCycle		1		
	minicab	2			
	moped	3	2		1
	motorbike	2			1
	other	7	2		
	scooter	23	4		
	superbike	4			1
	taxi	14		1	1
	(blank)	1			
Croydon	bus	1			
	car	139	14	2	12
	coach	2			
	cycle	21	2		
	goods	1			
	goodsSmall	4	1		
	goodsUnknown	1			1
	hireCycle	1			
	minibus	2			
	moped	3			
	motorbike	1			
	other	4			1
	scooter	12	1		1
	superbike	6	2		
	taxi	11			2
Ealing	bikeUnknown	3	1		
	bus	1	1		
	car	118	28		5
	cycle	26	4	1	
	goods	1			
	goodsSmall	8	1		1
	goodsUnknown	2	1		
	minicab	6	2		
	motorbike	3			
	other	3			
	scooter	17	6		2
	superbike	2			

	taxi	7			
Enfield	bikeUnknown	1			
	bus	3			
	car	162	29	3	6
	coach	1			
	cycle	18	1		3
	goods	1			
	goodsSmall	7	2		
	goodsUnknown	1			
	moped	2			1
	motorbike	1			
	other	2			
	scooter	15	2		
	superbike	6	2	1	
	taxi	3			1
	(blank)	3	2		
Greenwich	bikeUnknown	2	<del>-</del>		
	bus	1			1
	car	88	13	1	4
	coach	2	13		
	cycle	22	1	3	2
	eBike	1		3	1
	goodsSmall	6	1		2
	moped	2	1		
	motorbike	3	1		
	other	2	1		
	scooter	11	3	1	2
	superbike	4	3	1	
			1		
111	taxi	3			
Hackney	bikeUnknown	2	1		
	bus	7	3		1
	car	75	18	1	6
	coach	1			
	cycle	56	10	3	1
	eBike	1			
	goodsSmall	4		1	
	hireCycle	1			1
	minibus		1		
	minicab	2			1
	moped	1	2		1
	motorbike	3	2		1
	other	5			
	scooter	23	3		2
	superbike	4			

	taxi	4	6		1
	(blank)		1		
Hammersmith and Fulham	bikeUnknown	2			
	bus	3			
	car	52	5	2	5
	coach	1			
	cycle	44	3	1	1
	goodsSmall	3			
	minicab	3			
	moped	4			
	motorbike	3	1		1
	other	3			
	scooter	27	4	1	3
	superbike	1			
	taxi	5	1		
	(blank)	1			1
Haringey	bikeUnknown	1			
	bus	6			
	car	104	26	3	8
	coach	1			
	cycle	36	7	2	1
	goodsSmall				2
	goodsUnknown				1
	hireCycle	1			
	minicab	3			1
	motorbike	2			
	other	6			
	scooter	40	9		1
	superbike	5			
	taxi	7	2		
Harrow	bikeUnknown	1			
	bus	1			
	car	47	12	1	4
	cycle	15	2		
	goodsSmall	1			
	goodsUnknown	2	1		
	minicab	3			
	other	1	1		1
	scooter	10	1		
	superbike	1			
	taxi	1			
Havering	bus		1		
	car	76	25	1	6
	coach	3			

	cycle	12	1		
	goodsSmall	3			
	minicab				1
	other	1			1
	scooter	5	1		
	superbike	1			
	taxi	2	1		
Hillingdon	bus	3			
	car	84	19	1	7
	coach	1			
	cycle	15	1		
	goodsSmall	2			1
	hireCycle	1			
	minicab	1	1		1
	moped	2			
	motorbike		1		
	other	2			
	scooter	11	1	1	
	taxi	4	1		
Hounslow	bikeUnknown				1
	bus	2	1		1
	car	81	17	1	6
	coach			1	
	cycle	30	3		
	goodsSmall	2	1		
	minicab	1			1
	moped	3			
	motorbike		1		
	other	2			
	scooter	7	4		1
	superbike	1			
	taxi	3	1		
Islington	bikeUnknown	2			
J	bus			1	
	car	43	7		8
	cycle	73	8	3	4
	eBike	1			
	goodsSmall	4	2		
	goodsUnknown	2			
	hireCycle	1			
	minibus	1			
	minicab	1			
	mobility		1		
	- /				

	motorbike	1	1		
	other	4	1		
	scooter	32	4		1
	superbike	3	1		
	taxi	7	2		1
Kensington and Chelsea	bus	2	1		1
	car	47	11		3
	coach	1			
	cycle	41	4	1	2
	goodsSmall	7	1		
	hireCycle	1			
	minicab	3	1	1	
	mobility	1			
	motorbike	3			1
	other	3			
	rickshaw	1			
	scooter	29	2		1
	superbike	2	2		1
	taxi	8			
Kingston upon Thames	bikeUnknown	1			
	car	28		1	2
	cycle	15	1		1
	goodsSmall	3			
	horse	1			
	moped	2			
	motorbike	1			
	scooter	1	3	1	
	superbike		1		1
	taxi	1			
Lambeth	bikeUnknown	1			1
	bus	3	3	1	2
	car	79	13	2	8
	coach	2			
	cycle	77	9	2	10
	goodsSmall	7	2		
	minicab	1			
	moped	3	1		
	motorbike	1			
	other	5			
	scooter	19	3		4
	superbike	3			
	taxi	13	2		1
	ιαλι				
	(blank)				2

	car	91	9		11
	coach	1			1
	cycle	54	8		1
	eBike	1			
	goodsSmall	2			
	goodsUnknown	1			
	hireCycle	1			
	minicab	1			
	moped	5			
	motorbike	2	1		
	other	2			
	scooter	16			1
	superbike	2			2
	taxi	8			
Merton	bikeUnknown	1			
	bus	2			
	car	43	13		1
	coach	1			
	cycle	14			
	goods		1		
	goodsSmall	1			
	minicab	1			
	other	2			
	scooter	7	1		
	superbike	4			
	taxi	4	1		
	(blank)		1		
Newham	bus	1	1	1	
	car	126	46	3	14
	cycle	22	4		2
	eBike		1		
	goodsSmall	8	1		
	goodsUnknown	1			
	minibus	1			
	minicab	4	6		
	mobility	3			
	motorbike	2			
	other	5			1
	scooter	7	8		2
	superbike	2			
	taxi	10	2		
	(blank)	3			
Redbridge	bus	1			
Readinage	bus	_			

	coach	1			
	cycle	14	2		
	goodsSmall	2			
	hireCycle	1			
	other	3			
	scooter	9	2	1	1
	superbike	2	1		
	taxi	4	1		
	(blank)	2			
Richmond upon Thames	bikeUnknown	1			
	bus	1		1	
	car	14	3	1	1
	coach		1		
	cycle	31	5	2	
	eBike				1
	goodsSmall	5	1		
	minicab		1		
	scooter	10	2		
	superbike	3	1		
	taxi	1	1		1
Southwark	bikeUnknown	2			
-	bus	5			
	car	93	14	1	9
	coach	1			
	cycle	95	16	6	4
	goodsSmall	7	4	-	
	hireCycle	1	-		
	minicab		1		1
	mobility	1	-		
	moped		1		
	motorbike	1	<u>*</u>		
	other	2	2		1
	scooter	25	5		2
	superbike	3	<u> </u>		
	taxi	11	1		
	(blank)	1	_		1
Sutton	bus	1			
Jutton	car	38	8		4
	cycle	8	1	1	4
	goodsSmall	0	1	1	
	other	4		1	
		9			1
	scooter				1
	superbike	1			
	taxi	1			

Tower Hamlets	bikeUnknown	5			
	bus	7	1	1	
	car	112	37	2	11
	coach	2			
	cycle	87	17	1	
	goodsSmall	3			1
	goodsUnknown		1		
	hireCycle		1		
	minicab	3	4	1	
	mobility	1			
	moped	1			
	motorbike	3	2		
	other	6	1		
	scooter	35	9	2	2
	superbike	4	1		
	taxi	17	8		
Waltham Forest	bus	2	1		
	car	64	18		1
	coach	1			
	cycle	30	6	1	2
	goodsSmall	5			
	minicab	1			
	mobility	1			
	moped	2	1		
	motorbike	1	1		1
	other	3			
	scooter	13	2		2
	superbike	1			
	taxi	5	4		1
	(blank)	1			
Wandsworth	bikeUnknown	1			
	bus	2			
	car	63	15	1	8
	coach	3			
	cycle	64	9	1	4
	minicab	1			
	moped	2			
	motorbike	1			
	other	7		1	
	scooter	18	2	1	2
	superbike	5		1	
	taxi	7	2		
	(blank)				1
Westminster	bikeUnknown	4			

		bus	5	42		
		car	88	13		7
		coach	4			
		cycle	83	12	2	1
		goods				1
		goodsSmall	9	2		
		goodsUnknown	2			
		minibus		1		
		minicab	3	2		
		moped	8	1		
		motorbike	11	2		1
		other	7	1		
		rickshaw	3			
		scooter	38	6		2
		superbike	7			1
		taxi	37	5	1	1
	(blank)	car				1
Slight Total			5196	967	95	366
(blank)	Aviation Policing	car	4			
		goodsUnknown	1			
		(blank)	2			
	Barking and Dagenham	bus	4	1		1
		car	113	24		16
		coach	1			
		goods	1	1		1
		goodsSmall	16	4		2
		goodsUnknown	3			
		minicab	1			
		moped				1
		motorbike	1			
		other	11			2
		scooter	1			
		taxi	2	1		
		(blank)	69	12		11
	Barnet	bikeUnknown	1	1		
		bus	3			
		car	152	32	2	12
		coach	132	1		14
		cycle			1	
		goods	1		1	
		goodsLarge	3			
		goodsSmall	14	4		2
		goodsUnknown	6	4		۷
		minicab	O			1
		minicap				1

	moped	1			
	motorbike	1			
	other	5	1		
	taxi		1		
	(blank)	85	30	1	7
Bexley	bus	2			
	car	65	10		7
	coach	2			
	goods	2			
	goodsSmall	11	4		1
	goodsUnknown	2			
	moped	1			
	other	3			1
	scooter	2			
	taxi	1			
	(blank)	42	7		3
Brent	bikeUnknown	1			
	bus	4	1		
	car	136	41	2	10
	coach	2			
	cycle	3			
	goods		1		
	goodsSmall	11	4		2
	goodsUnknown	2			
	minicab	1			
	other	4	3		1
	scooter		1		2
	taxi	5			
	(blank)	93	41	2	6
Bromley	bikeUnknown	1			
	bus	1			
	car	93	22	4	9
	coach	1			
	cycle	2			1
	goods	1			
	goodsSmall	13	3		
	motorbike	2			1
	other	3			1
	scooter	2			
	taxi	1			
	(blank)	54	20	3	7
Camden	bikeUnknown	2			
	bus	1	1		
	car	82	28	6	4

	coach	1	3		
	cycle	9			
	goods	1			
	goodsSmall	19	2		
	goodsUnknown	2			
	motorbike	3			
	other	11	1		
	rickshaw	1			
	scooter	15			2
	superbike	1			
	taxi	25		3	3
	(blank)	103	30	8	3
Croydon	bus	1			
•	car	172	21	2	12
	coach	2			
	cycle	3			
	goods	1			1
	goodsSmall	9	1		
	goodsUnknown	3	_		1
	minibus	4			
	moped	1			
	other	9			1
	scooter	3	1		
	superbike		1		
	taxi	6	_		1
	(blank)	101	19	2	10
Ealing	bikeUnknown	1	13		10
	bus	1	1		
	car	146	41	1	9
	coach	3	1	-	1
	cycle	3			2
	goods	3	1		
	goodsLarge	3	2		
	goodsSmall	12	4		2
	goodsUnknown	8	1		
	minibus	1	_		
	minicab	4			1
	motorbike	2	1		
	other	10	1		2
	Other				1
		2			
	scooter	2			1
	scooter superbike	1			1
	scooter		37	1	8

	bus	2			1
		189	40	4	10
	car	4	40	4	10
	coach	1			
	cycle				
	goods	1			
	goodsSmall	13	2		1
	goodsUnknown	5	1		
	moped	2	1		
	motorbike	1			
	other	8			1
	scooter	1	1		
	taxi	5			
	(blank)	101	31	4	12
Greenwich	bikeUnknown	1			
	bus	2			
	car	113	18	5	11
	coach	2			
	cycle	1			
	eBike	1			
	goodsLarge				1
	goodsSmall	8			3
	goodsUnknown	1	1		
	minibus	1			
	other	4	1	1	
	scooter	2			
	superbike		1		1
	taxi	7	1		
	(blank)	56	16	3	9
Hackney	bikeUnknown	3	10		
· rackine y	bus	5	4	1	1
	car	138	42	5	9
	coach	2	42	3	9
	cycle	5			
	eBike	1 15		2	2
	goodsSmall	15	5	2	2
	goodsUnknown	4			
	minibus	1	2		
	minicab	1			1
	moped	1	1		
	motorbike	3	1		
	other	8	1		
	scooter	6	3		
	superbike		1		
	taxi	11	5		

	(blank)	100	42	3	7
Hammersmith and Fulham	bikeUnknown	1			
	bus	2		1	
	car	98	11	1	7
	coach	2			
	cycle	5			
	goods	1			1
	goodsSmall	14	4	1	3
	goodsUnknown	2			
	minibus	1			
	minicab	2			
	moped	3			
	other	6			1
	scooter	6		2	
	superbike				1
	taxi	18	1		
	(blank)	102	9	3	10
Haringey	bikeUnknown	1			
	bus	8			
	car	173	41	4	14
	coach	2			1
	cycle	2			
	goods				1
	goodsSmall	7	7		3
	goodsUnknown	4			
	minibus	1			
	minicab	4			1
	moped	1			
	other	3	3		
	scooter	4	1		3
	taxi	3	1		
	(blank)	100	37	5	13
Harrow	bikeUnknown	1			
	bus	1			
	car	61	17	1	6
	goodsSmall	1			
	goodsUnknown	3	1		
	minibus	2			
	minicab	1	1		
	moped	1			
	other	2			
	scooter	<del>-</del>	1		
	superbike	2			
	taxi	1			1

	(blank)	33	17	1	3
Havering	bus		1		
	car	79	30	1	8
	coach	2			
	cycle	1			
	goodsLarge	1			
	goodsSmall	7	2		
	goodsUnknown	6			
	motorbike	1			
	other	3			1
	taxi		1		
	(blank)	46	20		5
Hillingdon	bus	2			
	car	100	27	3	10
	coach	1			
	cycle	2			
	goodsLarge	1			
	goodsSmall	13	1		
	goodsUnknown				1
	minibus	1			
	minicab	1	1		1
	moped	1			
	other	4			
	scooter				1
	superbike	1			
	taxi	6			
	(blank)	60	19	1	8
Hounslow	bikeUnknown	1			
	bus	1	1		1
	car	113	24	1	8
	coach	2		1	
	cycle	2			
	goods	2			
	goodsLarge	1			
	goodsSmall	9	4		
	goodsUnknown	1			
	minicab				1
	mobility	1			
	other	5			
	scooter	1			
	taxi	5			
	(blank)	69	25		10
Islington	bikeUnknown	2	1		
	bus			1	

	car	123	24	3	
	cycle	11			
	eBike	1			
	goods	4			
	goodsSmall	14	3		
	goodsUnknown	3			
	minibus	1			
	moped	1			
	other	10	2		
	scooter	7	1		
	taxi	21	2		
	(blank)	97	24	4	
Kensington and Chelsea	bikeUnknown	2			
	bus	1	1		
	car	90	17		
	coach	1			
	cycle	2			
	eBike	1			
	goodsSmall	13	3		
	goodsUnknown	1			
	minibus				
	minicab	4	2	2	
	motorbike	1			
	other		1		
	rickshaw	1			
	scooter	6	1		
	taxi	21			
	(blank)	70	21	2	
Kingston upon Thames	bus		1		
	car	50	3	1	
	cycle	1			
	goodsSmall	2	1	1	
	moped				
	other	3	1		
	scooter	1	1		
	taxi	1			
	(blank)	28	5		
Lambeth	bikeUnknown	1	1		
	bus	4	3	1	
	car	163	26	5	
	coach	6	1		
	cycle	7			
	goodsSmall	24	5		
	hireCycle	1			

	minibus				2
	minicab	1			
	moped	1			
	motorbike	1	1		
	other	11			
	scooter	3		1	3
	taxi	12	2		
	(blank)	126	20	5	17
Lewisham	bus	2	1		2
	car	146	19		16
	coach	1			1
	cycle	2			
	goods	1			
	goodsLarge		1		
	goodsSmall	9			
	goodsUnknown	4			
	minibus	1			
	minicab	1			
	moped	3			
	other	4	1		1
	scooter	3			
	taxi	14			
	(blank)	94	18		13
Merton	bus	1			
	car	62	19		1
	coach	1			
	cycle		1		
	goodsSmall	6	3		
	goodsUnknown	1	3		
	minicab	1			
	other	1			
	taxi	3			
	(blank)	41	19		1
Newham	bikeUnknown	1	1		
ve wiiaiii	bus	1	1	1	
	car	158	60	3	16
	cycle	5		<u> </u>	10
	goods	2	1		
	goodsSmall	8	4		2
	goodsUnknown	4	4		۷
	minibus	1	1		
	minicab	2	3		
			3		
	mobility	1			

	motorbike	1			
	other	7	1		1
	scooter	1			
	taxi	4	1	1	
	(blank)	100	52	2	13
Redbridge	agricultural	1			
	bus	1			
	car	164	21	1	11
	coach	3			
	cycle	1			
	goodsSmall	9	1		2
	goodsUnknown	1			
	minibus	1			
	other	7	1		
	scooter		1		
	taxi	1			
	(blank)	98	17	1	8
Richmond upon Thames	bus			1	
	car	48	12	3	3
	coach	1	1		
	cycle	6	1		
	goodsSmall	11	1		
	goodsUnknown	1	1		
	minicab	1			
	moped	1			1
	other	1		1	
	scooter	2	1		
	taxi	1	1		1
	(blank)	44	12	2	3
Southwark	bikeUnknown	3			
	bus	2	1		
	car	166	36	4	14
	coach	2	1	1	
	cycle	5			1
	goods	2			
	goodsSmall	30	3		1
	goodsUnknown	6			
	minibus	-	1	1	1
	minicab	2	1		
	mobility	1			
	moped				1
	motorbike	5			
	other	8			1
	scooter	2	2		

	superbike	1			
	taxi	23		1	2
	(blank)	110	38	5	11
Sutton	bus	1			
	car	50	8	2	3
	eBike	1			
	goodsSmall	2	1		
	goodsUnknown		1		
	minibus	1			
	other	1			
	scooter				1
	superbike	1			
	(blank)	31	8	1	1
Tower Hamlets	bikeUnknown	6			
	bus	6	2	1	1
	car	209	76	6	16
	coach	3		1	
	cycle	8			
	goods	2			
	goodsSmall	16	2		2
	goodsUnknown	7	2		
	hireCycle	1			
	minicab	5	2	1	
	motorbike	2	1		
	other	11	2		
	scooter	6	2	1	
	superbike		1		
	taxi	21	1		1
	(blank)	160	60	3	14
Waltham Forest	bus	2	1		
	car	99	28	1	8
	cycle	1			
	goodsSmall	11	3		1
	goodsUnknown	3			
	minibus		1		
	minicab	1			1
	moped	1			
	other	10	1		
	scooter	3	1		1
	superbike	1			
	taxi	4	2		1
	(blank)	65	26		4
Wandsworth	bikeUnknown	2			
	bus	3			

and Total			13786	3014	286	1208
lank) Total			7970	1913	181	724
		(blank)				1
		scooter				1
	(blank)	car				1
		(blank)	144	34	2	12
		taxi	56	8	2	1
		superbike	1			
		scooter	6			
		rickshaw	1	<u> </u>		
		other	8	1		
		motorbike	4	<u> </u>		
		moped	8	1		
		minicab	8	3		1
		minibus	1	1		
		hireCycle	1	1		
		goodsSmall goodsUnknown	4	1	1	1
		goods	24	5	1	1
		cycle	2			
		coach	6 17			
		car		36	2	12
		bus	160	26	2	12
	Westminster	bikeUnknown	5 13	1		
	M/a atualiu atau	(blank)	100	26	5	12
		taxi	9	2		12
		superbike	2	2		
		scooter	3			
		other	10		1	
		motorbike	3	1		
		moped	3			1
		minicab	2			
		minibus				1
		goodsSmall	13	1		
		goods	1			
		cycle	4			
		coach	5			
		car	134	28	5	18

Financial Year	Total £
2015-16	132,281,280
2016-17	134,349,222
2017-18	138,698,172
2018-19	154,748,133

# **Indecent Images of Children / Number of Arrests and Offences**

Number of arrests2015Number of offences1,957

2016	2017	2018	2019
844	775	760	695
1.959	1.511	1.155	905

Year	No. of taxi claims	Amount (£)
2015	55	£909.65
2016	1920	£37,192.64
2017	1368	£30,482.19
2018	1358	£25,532.15
2019	1175	£24,180.54

Full (FSC) and partial station closures (PSC) from 2014/15 to 2019-20\* (up to 01 February 2020), due to overcrowding

	2014-15	2014-15	2015-16	2015-16	2016-17	2016-17	2017-18	2017-18	2018-19	2018-19	2019-20*	2019-20*
Location	FSC	PSC	FSC	PSC								
BANK and MONUMENT	1		1				1	1			1	
BOND STREET					2							
CHANCERY LANE							1					
CHARING CROSS						1						
CLAPHAM COMMON	1										1	
EARLS COURT											1	
ELEPHANT & CASTLE												1
EUSTON	1				1							
EUSTON SQUARE					2							
FINSBURY PARK						1						
GREEN PARK									1			
HAMPSTEAD				1								
HIGHBURY & ISLINGTON				1								
HOLBORN					1		1		1		1	
HOLLAND PARK					1							
HOLLOWAY ROAD			1		1				1		1	
HYDE PARK CORNER						1					1	
KINGS CROSS ST. PANCRAS					2		3					
LEICESTER SQUARE			1	1			1					
LONDON BRIDGE									1			
MARBLE ARCH						1						
MARYLEBONE						1						
MOORGATE	1											
NORTH GREENWICH				1							1	
OLD STREET					1			1			1	
OXFORD CIRCUS	1	3	0	75		107		37		21		16
PICCADILLY CIRCUS			1			1		1	1			
QUEENSWAY							1					
REGENTS PARK	1											
RUSSELL SQUARE								1			1	
SEVEN SISTERS					1					1		
SOUTH KENSINGTON							1				1	
SOUTHWARK											1	
ST. JOHNS WOOD							1				1	1
STRATFORD					1							
TOTTENHAM COURT ROAD					1							
TOWER HILL	4								2			
VICTORIA	1		1									
WARREN STREET				1	1							
WEST HAM					1						1	
WESTMINSTER	1								1			
WOOD GREEN					1							
Total	12	3	5	80	17	113	10	41	8	22	13	18



#### Offences with a Female Victim

#### 01/01/2015 to 31/01/2020

Protective Marking	OFFICIAL
Suitable for Publication Scheme	Yes
Ad-Hoc Reference Number	19206
FOIA/MOPAC Ref Number	2020/0800
Summary	Offences with a Female Victim for the period 01/01/2015 to 31/01/2020
Creating Branch / Directorate	MetHQ - Information and Insight
Date Created	14/02/20
Review Date	13/02/21

### This report uses LIVE DATA extracted from: CRIS

Date Live data was extracted: 14/02/2020

The data in this report reflects <u>live data</u> which may be subject to small changes over time

Police forces in the United Kingdom are routinely required to provide crime statistics to government bodies and the recording criteria is set nationally. However, the systems used for recording these figures are not generic, nor are the procedures used locally in capturing the crime data. It should be noted that for these reasons this force's response to your questions should not be used for comparison purposes with any other response you may receive.



## **Aggravated Burglaries**

### 01/01/2015 to 31/12/2019

Protective Marking	OFFICIAL
Ad-Hoc Reference Number	19209
MQ Ref Number	2020_0850
Summary	Aggravated Burglaries for the period 01/01/2015 to 31/12/2019
Creating Branch / Directorate	MetHQ - Information and Insight
Date Created	13/02/20
Review Date	12/02/21

# This report uses LIVE DATA extracted from: CRIS MIS

Date Live data was extracted: 13/02/2020

The data in this report reflects live data which may be subject to small changes over time



#### **Notes**

Last Refresh Date: 13/02/2020

Ad-Hoc Req: 19209

The data in this report has been extracted from the Crime Report Information System (CRIS MIS) on 13/02/2020.

It details the number of Aggravated Burglary offences recorded on CRIS between 01/01/2015 and 31/12/2019.

The data in this report has been extracted for the following Home Office Classification Codes:

029/00 - Aggravated Burglary in a Dwelling

029/81 - Aggravated Burglary Residential

031/00 - Aggravated Burglary in a building other than a Dwelling

031/81 - Aggravated Burglary Business and Community

The data is displayed by Owning Borough and by the year the offence was recorded on CRIS.

Note that Robberies arising from an original offence of Aggravated Burglary have been excluded, as these are recorded and counted as **Robberies** under HOCR and the Most Serious Offence rule.

Police forces in the United Kingdom are routinely required to provide crime statistics to government bodies and the recording criteria is set nationally. However, the systems used for recording these figures are not generic, nor are the procedures used locally in capturing the crime data. It should be noted that for these reasons this force's response to your questions should not be used for comparison purposes with any other response you may receive.



#### Aggravated Burglaries by Borough, recorded between 01/01/2015 and 31/12/2019

Borough	2015	2016	2017	2018	2019
Barking & Dagenham	8	14	24	29	14
Barnet	9	22	41	30	57
Bexley	4	5	9	19	28
Brent	7	3	34	33	41
Bromley	7	10	22	20	11
Camden	10	10	18	15	26
Croydon	15	18	34	26	30
Ealing	10	14	23	48	40
Enfield	5	20	22	22	32
Greenwich	9	22	26	21	30
Hackney	9	14	19	19	10
Hammersmith & Fulham	7	7	8	14	11
Haringey	11	16	17	36	22
Harrow	7	13	20	26	33
Havering	5	18	17	17	16
Heathrow	0	0	0	0	1
Hillingdon	7	10	25	34	42
Hounslow	12	12	23	29	42
Islington	12	6	19	19	22
Kensington & Chelsea	4	5	14	13	14
Kingston Upon Thames	0	2	6	6	15
Lambeth	9	11	16	14	14
Lewisham	7	15	39	32	27
Merton	1	6	5	9	10
Newham	12	15	16	25	23
Redbridge	11	9	16	30	21
Richmond Upon Thames	3	10	9	20	10
Southwark	2	15	30	17	22
Sutton	4	5	13	15	17
Tower Hamlets	10	12	22	20	17
Waltham Forest	9	10	17	19	16
Wandsworth	4	7	6	12	10
Westminster	8	7	12	14	16
Grand Total	238	363	622	703	740



# Offences relating to passengers drunk on a aircraft

### 2015 - 2019

Protective Marking	OFFICIAL
Suitable for Publication Scheme	Yes
FOIA/MOPAC Ref Number	2020/0851
Summary	Offences relating to passengers drunk on a aircraft for the period 2015 - 2019
Creating Branch / Directorate	MetHQ - Information and Insight
Date Created	14/02/20
Review Date	13/02/21

# This report uses LIVE DATA extracted from: CRIS

Date Live data was extracted:14/02/2020

The data in this report reflects live data which may be subject to small changes over time



Source System
Live data was extracted from CRIS on 14/02/2020

Date Range
01/01/2015 - 31/12/2019

Definition

Offence of Enter aircraft when drunk / be drunk in aircraft by airport



### Enter an aircraft when drunk / be drunk in aircraft January 2015 - December 2019

### **Heathrow Airport**

Airport	Heathrow			
Offence	<b>Location Type Desc</b>	2017	2018	2019
Enter aircraft when drunk / be drunk in aircraft	RD Airport - Term Build	3	0	3
	RI Aircraft Cabin	3	20	17
	RN In Transit - On Aircraft	1	3	7
	RW Airside Arrivals	1	0	2
	RX Airside Departures	2	0	1
Grand Total		10	23	30

#### **London City Airport**

Airport	London City	
Offence Expansion	Location Type Desc	2018
Enter aircraft when drunk / be drunk in aircraft	RI Aircraft Cabin	1
Grand Total		1



### Offences committed at KFC & McDonalds

### 2015 - 2019

Protective Marking	OFFICIAL
Suitable for Publication Scheme	Yes
FOIA/MOPAC Ref Number	2020/0853
Summary	Offences committed at KFC & McDonalds for the period 2015 - 2019
Creating Branch / Directorate	MetHQ - Information and Insight
Date Created	14/02/20
Review Date	13/02/21

# This report uses LIVE DATA extracted from: CRIS MIS

14/02/20

The data in this report reflects live data which may be subject to small changes over time



**Source System** 

Live data was extracted from CRIS on 14/02/2020

**Date Range** 

Last Refresh Date: 14/02/2020

Ad-Hoc Req: 19210

01/01/2015 - 31/12/2019

Definition

Table one shows Offences that have occurred at KFC or outside KFC restaurants.

Table two shows Offences that have occurred at McDonalds or outside McDonalds restaurants.



#### Table ONE - Offences that have occurred at KFC restaruants between 2015 to 2019

KFC - Offences	2015	2016	2017	2018	2019
Violence Against the Person	40	59	53	66	67
Sexual Offences	2	0	2	6	4
Robbery	9	7	17	20	30
Burglary	1	1	2	8	4
Theft	60	57	56	74	134
Vehicle Offences	2	10	14	10	7
Arson and Criminal Damage	7	13	10	8	15
Drug Offences	23	20	13	9	19
Possession of Weapons	0	2	2	1	4
Public Order Offences	7	22	23	26	30
Miscellaneous Crimes Against Society	1	0	3	5	2
Other Accepted Crime	13	5	3	4	6
Grand Total	165	196	198	237	322

Table TWO - Offences that have occurred at McDonalds restaruants between 2015 to 2019

McDonalds - Offences	2015	2016	2017	2018	2019
Violence Against the Person	1227	1426	1619	1502	1559
Sexual Offences	62	52	85	68	87
Robbery	165	181	334	357	457
Burglary	37	47	107	74	54
Theft	1264	1167	1386	1483	2372
Vehicle Offences	51	59	81	86	114
Arson and Criminal Damage	248	272	310	251	224
Drug Offences	151	174	218	175	247
Possession of Weapons	39	51	79	72	75
Public Order Offences	465	546	606	586	546
Miscellaneous Crimes Against Society	27	29	40	34	34
Other Accepted Crime	271	247	122	114	109
Grand Total	4007	4251	4987	4802	5878



# Released under investigation Knife crime

## 2015 - 2019

Protective Marking	OFFICIAL
Suitable for Publication Scheme	Yes
Ad-Hoc Reference Number	19220
FOIA/MOPAC Ref Number	MQ 2020/0857
Summary	For each of the years 2015, 2016, 2017, 2018 and 2019, please provide a breakdown of knife crime suspected offenders who have been released under investigation broken down by crime type?
Creating Branch / Directorate	MetHQ - Information and Insight
Date Created	14/02/12
Review Date	13/02/13

# This report uses LIVE DATA extracted from: <System>

Date Live data was extracted:

The data in this report reflects live data which may be subject to small changes over time



Data extracted from the Crime Recording System

Date Range 2015 -2019

There is no specific Offence of knife crime and offences are is not obtainable from Custody Records Knife crime defined as Violence, Robbery or Sexual offences where Knife was used to injure or threaten or a knife was intimated in the commission of an offence

Released Under Investigation was not recorded until April 2017



Knife Crime Released Under Investigation CY 2018 - 2019

<b>Major Crime Classification</b>	<b>Minor Crime Classification</b>	2018	2019
Robbery	Business Property	21	13
	Personal Property	246	210
Robbery Total		267	223
Sexual Offences	Other Sexual	1	1
	Rape	10	15
Sexual Offences Total		11	16
Violence Against the Person	Assault with Injury	31	23
	Murder	16	9
	Other Violence	32	43
	Serious Wounding	276	202
Violence Against the Person Total		355	277
Grand Total		633	516

Year	Number of individuals caught using a Nominee Pass	
2015		34
2016		38
2017		43
2018		39
2019	30	

Year	Number of individuals caught using a Staff Pass	
2015	20	
2016	20	
2017	14	
2018	15	
2019	20	



# **MQ Knife Crime Victims and Accused by Age**

## 01/01/2015 to 31/12/2019

Protective Marking	OFFICIAL
Ad-Hoc Reference Number	19211
MQ Ref Number	2020/0861
Summary	MQ Knife Crime Victims and Accused by Age for the period 01/01/2015 to 31/12/2019
Creating Branch / Directorate	MetHQ - Information and Insight
Date Created	14/02/20
Review Date	13/02/21

# This report uses LIVE DATA extracted from: CRIS

Date Live data was extracted: 13/02/2020

The data in this report reflects live data which may be subject to small changes over time



**Source System: CRIS** 

Date Range: 01/01/2015 to 31/12/2019

Definition: This report includes count of Knife Crime offenders (accused) and Victims broken down by age group in

two separate tables.

Caveats:

Please note that when the age of a victim has been recorded as 0, the age was either not recorded or inputted incorrectly.



Table 1: Knife Crime Offenders brokwndown by age - 01/01/2015 to 31/12/2019

Age Range	2015	2016	2017	2018	2019
1 to 9	1	2	0	0	0
10 to 14	183	186	205	190	140
15 to 19	1,030	849	928	915	759
20 to 24	496	472	536	430	362
25 to 30	367	345	390	335	304
31 to 34	286	286	303	223	189
35 to 39	246	207	217	212	145
40 to 44	160	182	147	149	121
45 to 49	152	164	131	106	80
50 to 54	103	92	118	86	57
55 to 59	48	32	45	45	30
60+	43	41	36	42	28
Grand Total	3,115	2,858	3056	2,733	2,215

Tabel 2: Knife Crime Victims brokendown by age - 01/01/2015 to 31/12/2019

Age Range	2015	2016	2017	2018	2019
1 to 9	30	37	47	39	34
10 to 14	741	863	1,237	1,067	1,387
15 to 19	2,255	2,565	3,402	3,365	4,022
20 to 24	1,878	1,983	2,525	2,455	2,586
25 to 29	1,525	1,667	1,988	2,043	1,919
30 to 34	1,085	1,248	1,643	1,755	1,632
35 to 39	820	946	1,222	1,279	1,232
40 to 44	688	713	896	936	979
45 to 49	529	640	733	736	756
50 to 54	390	436	560	574	571
55 to 59	240	300	328	354	388
60 +	247	308	437	453	442
Grand Total	10,428	11706	15,018	15,056	15,948



# Number Of People Proceeded Against And Victims For Robbery, By Age Groups

# Recorded Between 01/01/2015 And 31/12/2019

Protective Marking	OFFICIAL
Ad-Hoc Reference Number	19212
MQ Ref Number	2020_0863
Summary	Number Of People Proceeded Against And Victims For Robbery, By Age Groups for the period Recorded Between 01/01/2015 And 31/12/2019
Creating Branch / Directorate	MetHQ - Information and Insight
Date Created	14/02/20
Review Date	13/02/21

# This report uses LIVE DATA extracted from: CRIS

Date Live data was extracted: 14/02/2020

The data in this report reflects live data which may be subject to small changes over time



Source System: This live data was extracted from CRIS on 14/02/2020.

Date Range: The supervisor recorded date was set to be between 01/01/2015 and 31/12/2019.

Number Of People Proceeded Against And Victims For Robbery By Age Groups, breakdown by: calendar year.

All of these offences reported to MPS within the given time frame where the following Home Office Codes were applied:

Group Code Equal to: 034 - Robbery

Sub Code in List: 00,01,02,11,12,21,22,91,92.

Robbery (paper code) - 00

Robbery - 01 Robbery - 02

Robbery of personal property - 11

Robbery of business property - 12

Robbery of personal property - 21

Robbery of business property - 22

Robbery of personal property - 91

Robbery of business property - 92

Caveats: This request requiered two separate CRIS run. One for PPA (people proceeded against) and another one for the victims. Therefore, this data presented on two pivot tables.

Please note that, the police officer might mistyped or not recorded the victim's age so this can apply to age 0.



# Number Of People Proceeded Against for Robbery By Age Groups Recorded Between 01/01/2015 and 31/12/2019

Age Group	2015	2016	2017	2018	2019
1-10	2	1	0	0	0
11-20	1570	1635	1534	1499	1590
21-30	888	704	668	670	639
31-40	459	400	436	310	328
41-50	196	158	169	148	159
51-60	49	43	47	55	45
61-69	9	3	3	5	2
*70+	0	1	1	0	1
<b>Grand Total</b>	3173	2945	2858	2687	2764

### Number Of Robbery Victims By Age Groups Recorded Between 01/01/015 and 31/12/2019

Age Group	2015	2016	2017	2018	2019
0	1381	1336	1851	2101	2509
1-10	113	108	125	106	135
11-20	6411	7116	9859	10216	14083
21-30	6746	6759	9079	9235	10414
31-40	4074	4137	5629	5907	6408
41-50	2460	2509	3542	3585	3810
51-60	1395	1536	2087	2333	2517
61-70	679	755	971	1101	1259
71-80	341	366	408	533	717
81-90	153	198	219	252	335
91-100	22	29	33	31	36
*101+	1	3	0	2	11
<b>Grand Total</b>	23776	24852	33803	35402	42234

<sup>\*</sup> Please note that 101+ includes that age of: 101,109,110.

<sup>\*</sup> Please note that 70+ includes the age of: 74,75,86.

2019-20														
	1	2	3	4	5	6	7	8	9	10	11	1	Δ.	verage for year (upto period 11)
Bakerloo	26.01	26.23	26.33	26.57	26.42	26.60	26.52	26.70	26.79	26.34	26.62	i	1	26.47
Central	28.47	28.44	28.58	28.88	28.89	29.07	28.81	28.90	28.99	28.30	28.79			28.74
Circle and Hammersmith & City	26.53	26.67	26.88	26.98	27.00	26.99	27.14	27.23	27.03	26.45	26.75			26.88
District	30.20	30.09	30.30	30.52	30.55	30.35	30.64	30.60	30.64	29.90	29.97			30.34
Jubilee	25.82	25.86	26.19	26.12	26.14	26.00	26.23	26.61	26.44	25.65	26.08			26.10
Met	31.49	32.03	32.10	32.31	32.93	32.83	33.17	33.20	33.14	32.51	32.69			32.58
Northern	27.38	27.41	27.49	28.02	27.86	27.76	27.89	28.08	27.97	27.48	27.56			27.72
Piccadilly	29.56	29.43	29.71	30.15	30.16	30.19	30.07	29.99	30.20	30.12	29.54			29.92
Victoria	25.63	25.67	25.65	25.79	25.69	25.98	26.12	26.06	26.07	25.39	25.72			25.80
0040.40														
2018-19	1	2	3	4	5	6	7	8	9	10	11	12	13	Average for year
Bakerloo	26.03	25.98	26.36	26.36	26.37	26.24	26.34	26.46	26.40	26.09	26.08	26.27	26.12	26.24
Central	28.45	28.41	28.71	29.01	28.69	28.51	28.54	28.87	28.80	28.42	28.63	28.55	28.58	28.63
Circle and Hammersmith & City	26.49	26.45	26.68	27.02	26.98	26.75	26.94	27.12	26.87	26.25	26.52	26.58	26.49	26.70
District	30.03	29.87	29.81	30.48	30.55	29.92	30.39	30.60	30.27	29.64	29.78	30.06	29.78	30.09
Jubilee	25.84	25.77	25.91	26.09	26.06	25.88	26.03	26.40	26.08	25.58	25.73	25.87	25.83	25.93
Met	31.97	31.55	31.76	32.30	32.60	32.13	31.91	33.00	32.65	31.54	31.76	31.98	31.61	32.06
Northern	27.32	27.22	27.71	27.88	27.98	27.76	27.69	27.91	27.70	27.28	27.45	27.55	27.45	27.61
Piccadilly	29.69	29.54	29.91	30.31	30.22	29.90	30.05	30.34	30.41	30.01	29.43	29.44	29.30	29.89
Victoria	24.85	24.92	25.19	25.22	25.23	25.22	25.42	25.58	25.38	24.85	25.06	25.36	25.40	25.21
1		24.02	20.10	20.22	20.20	20.22	20.72	20.00	20.00	24.00	20.00	20.00	20.40	20.21
•														
2017-18		•	•		_	•	-	•	•	40	44	40	امه	<b>.</b>
<b>5</b>	1	2	3	4	5	6	7	8	9	10	11	12	13	Average for year
Bakerloo	25.99	25.82	26.01	25.99	26.23	26.31	26.35	26.35	26.40	25.90	26.07	26.25	25.98	26.13
Central Circle and Hammersmith & City	28.25 26.09	28.16 26.14	28.41 26.55	28.50 26.62	28.64 26.66	28.50 26.67	28.53 26.54	28.72 26.89	28.91 26.73	28.39 26.29	28.71 26.53	28.96 26.78	28.63 26.55	28.56 26.54
District														
Jubilee	29.82	29.61	30.10	30.28	30.37	30.29	30.24	30.47	30.45	30.09	30.09	30.45	30.12	30.18
Met	25.55 31.51	25.40 31.54	25.69 31.90	25.84 32.13	26.01 32.52	25.91 32.32	25.89 32.19	25.98 32.87	25.91 32.55	25.43 32.27	25.75 32.24	25.98 32.45	25.80 31.95	25.78 32.19
Northern	27.06	26.99	27.17	27.33	32.52 27.65	32.32 27.57	32.19 27.48	32.87 27.71	32.55 27.71	32.27 27.36	32.24 27.38	32.45 27.65	27.25	32.19 27.41
Piccadilly	29.28	29.20	29.52	29.80	29.92	30.15	30.19	30.21	30.04	29.84	29.37	29.88	29.50	29.76
Victoria	24.72	24.53	24.82	24.75	24.97	25.10	25.05	25.08	25.11	24.51	24.74	25.00	24.89	24.87
Violonia	24.72	24.55	24.02	24.75	24.51	25.10	25.05	25.00	20.11	24.51	24.74	25.05	24.03	24.07
'														
2016-17													i	1
	1	2	3	4	5	6	7	8	9	10	11	12	13	Average for year
Bakerloo	26.15	26.09	26.28	26.33	26.02	26.22	26.01	26.06	26.47	25.83	26.44	26.05	25.87	26.14
Central	28.30	28.37	28.51	28.68	28.10	28.42	28.27	28.38	28.67	27.96	28.43	28.35	28.19	28.36
Circle and Hammersmith & City	26.45	26.46	26.71	26.81	26.48	26.56	26.21	26.43	26.79	26.15	26.43	26.42	26.09	26.46
District	29.92	29.83	30.25	30.24	30.10	30.04	30.06	30.23	30.56	29.78	30.02	30.16	29.59	30.06
Jubilee	25.61	25.54	26.00	25.87	25.64	25.73	25.55	25.74	25.79	25.05	25.71	25.65	25.27	25.63
Met	32.15	32.13	32.56	32.78	32.33	32.53	31.99	32.54	32.50	32.12	32.25	32.28	31.60	32.29
Northern	27.20	27.25	27.24	27.44	27.13	27.18	27.15	27.31	27.56	26.92	27.13	27.15	26.99	27.21
Piccadilly	29.27	29.30	29.54	29.75	29.74	30.00	29.56	29.60	30.79	30.23	29.48	29.22	28.85	29.64
Victoria	25.27	25.38	25.30	25.54	24.96	24.87	24.77	24.93	25.05	24.56	24.95	24.62	24.56	24.98

Financial Year	Number of Penalty Fares issued	Number of Irregularity Reports (IR) Submitted
2014/15	83,885	26,268
2015/16	73,315	32,894
2016/17	85,493	37,288
2017/18	76,554	31,891
2018/19	87,319	37,288
2019/20 YTD	66,164	25,528

Please note that prosecutions were centralised for all modes in 2017. Prior to this, each mode conc


Per mode, data for IRs is held;

Bus – from 2013/14 to 08/12/2019 London Underground – from 2016/17 to 05/01/2020

TfL Rail - 2016/17 to 05/01/2020

London Overground – 2017/18 to 05/01/2020

Docklands Light Railway - 2017/18 to 05/01/2020



Financial Year	Number of Successful Fare Evasion Prosecutions
2014/15	12,662
2015/16	17,050
2016/17	20,600
2017/18	21,851
2018/19	31,003
2019/20 YTD	21,652

Prosecutions were centralised for all modes in 2017. Prior to this, each mode conducted prosecutions seg

Per mode, data is held;

Bus – from 2013/14 to 08/12/2019 London Underground – from 2016/17 to 05/01/2020 TfL Rail – 2016/17 to 05/01/2020 London Overground – 2017/18 to 05/01/2020 Docklands Light Railway – 2017/18 to 05/01/2020

Please note that some cases that have been reported for consideration of prosecution are dealt with thro



Buildings contracted for retrofit under Retrofit Accelerator - Workplaces between 1 January 2019 and 14 February 2020

		Number
		of
Site	London Borough / sector	buildings
Oakleigh Road Depot	London Borough of Barnet	1
Copthall Depot	London Borough of Barnet	1
Hendon Town Hall	London Borough of Barnet	1
Hendon Library	London Borough of Barnet	1
Chipping Barnet Library Library	London Borough of Barnet	1
Burnt Oak Library & Customer Support Centre	London Borough of Barnet	1
Edgware Library	London Borough of Barnet	1
Mill Hill Park - Bowls Green - Pavilion	London Borough of Barnet	1
North Finchley Library	London Borough of Barnet	1
East Finchley Library	London Borough of Barnet	1
Golders Green Library	London Borough of Barnet	1
Oak Hill Pavilion	London Borough of Barnet	1
Canada Villa	London Borough of Barnet	1
Family Resource Centre Offices	London Borough of Barnet	1
Northala Visitor Centre	London Borough of Ealing	1
PVSOL Dominion Centre & Library	London Borough of Ealing	1
PVSOL Greenford Assembly Hall	London Borough of Ealing	1
PVSOL Greenford Refuse & Recycling Centre	London Borough of Ealing	1
PVSOL Perivale Park	London Borough of Ealing	1
PVSOL Short Break Services	London Borough of Ealing	1
Palmers Green Library	London Borough of Enfield	1
Swan Annexe	London Borough of Enfield	1
Ordnance Unity Centre	London Borough of Enfield	1
Ridge Avenue Library	London Borough of Enfield	1
Craig Park Youth Centre	London Borough of Enfield	1
Albany Park Bowls Club (Block D)	London Borough of Enfield	1
Albany Park Changing Room (Block E)	London Borough of Enfield	1
Albany Park Caretaker's Hut (Block F)	London Borough of Enfield	1
Albany Youth Centre	London Borough of Enfield	1
Bowes Library (Block A)	London Borough of Enfield	1
Clowes Pavilion	London Borough of Enfield	1
Croyland Road Youth Centre	London Borough of Enfield	1
Fore Street Library	London Borough of Enfield	1
Bush Hill Park Library	London Borough of Enfield	1
New Options	London Borough of Enfield	1
Oakwood Library	London Borough of Enfield	1
Pymmes Park North Pavilion (Block A) 1,06	London Borough of Enfield	1
Salisbury House	London Borough of Enfield	1
Winchmore Hill Library	London Borough of Enfield	1
Bush Hill Park Pavilion Rooms	London Borough of Enfield	8

Dark Hill Dark Old Darreland III	Landar Barrack of Erfold	
Bush Hill Park Old Peoples' Hut	London Borough of Enfield	1
Pymmes Park - Depot, Old Peoples' Centre	London Borough of Enfield	1
St David's Park Workshop/Office	London Borough of Enfield	1
Tottenhall Sport Pavilion	London Borough of Enfield	3
Trent Park Bothy Office/Depot	London Borough of Enfield	1
Bullsmoor Library	London Borough of Enfield	1
Broomfield Park Changing Rooms (Block B)	London Borough of Enfield	1
Broomfield Park Bowls Pavilion/Mess Room	London Borough of Enfield	1
Durants Park Bowls Pavilion (Block C)	London Borough of Enfield	1
Durants Park - Mess Room (B)	London Borough of Enfield	1
Florence Hayes Recreation Ground	London Borough of Enfield	1
Hazelwood Sports Pavilion	London Borough of Enfield	1
Henry Barrass Changing Rooms	London Borough of Enfield	1
Community Link	London Borough of Enfield	2
Hillyfields Depot	London Borough of Enfield	2
Palace Gardens Multi-Storey Car Par	London Borough of Enfield	1
John Wilkes House	London Borough of Enfield	2
Park Avenue Day Centre	London Borough of Enfield	1
Civic Centre Multi-Storey Car Park	London Borough of Enfield	2
Fairholme Primary School	London Borough of Hounslow	4
St. Mary's Catholic Primary School	London Borough of Hounslow	2
Hounslow school - Belmont primary school	London Borough of Hounslow	1
Ashmole Primary	London Borough of Hounslow	4
Bonneville Primary	London Borough of Hounslow	2
Henry Fawcett Primary	London Borough of Hounslow	1
Jessop Primary	London Borough of Hounslow	2
Jubilee Primary	London Borough of Hounslow	1
Loughborough Primary	London Borough of Hounslow	1
Richard Atkins Primary	London Borough of Hounslow	1
Stockwell Primary	London Borough of Hounslow	1
Sudbourne Primary	London Borough of Hounslow	1
Telferscot Primary	London Borough of Hounslow	1
Woodbridge Park	London Borough of Hounslow	1
Chatsworth	London Borough of Hounslow	1
Hounslow Heath	London Borough of Hounslow	1
Cranford	London Borough of Hounslow	1
Grove Road	London Borough of Hounslow	1
Springwell Infants	London Borough of Hounslow	1
Orchard	London Borough of Hounslow	1
Marlborough	London Borough of Hounslow	
TfL Croydon Tramlink	GLA family	
TfL TUCA	GLA family	1
North Middlesex offiversity Hospital NHS	Health	1
Royal Marsden NHS Foundation Trust	Health	1
United College Group	Higher Education	1
Jimea Conege Group	oc. Education	

Mary's Road, University of West London	Higher Education	1
Paragon House, University of West London	Higher Education	1

Month	DVS Permits Issued
Oct-19	522
Nov-19	5,579
Dec-19	847
Jan-20	3,037
Feb-20	1,008
Total	10,993

Year	2000	2001	2002	2003	2004	2005	2006	2007	2008	2009
London bus operator groups	21	22	19	18	19	18	17	14	13	10

2010	2011	2012	2013	2014	2015	2016	2017	2018	2019	2020
10	10	11	9	9	10	10	10	10	10	10

Year	2000	2001	2002	2003	2004	2005	2006	2007	2008	2009
Not for profit or mutual bus operators	2	2	2	2	3	3	3	3	2	1
2010	2011	2012	2013	2014	2015	2016	2017	2018	2019	2020
1	1	1	1	1	2	2	2	2	2	2

PK_REF_ID	WEEK_DAYS	SATURDAY
BD001	1500 - 1900	1500 - 1900
BD012	24 Hours (All Day)	24 Hours (All Day)
BD024	24 Hours (All Day)	24 Hours (All Day)
BD027	24 Hours (All Day)	24 Hours (All Day)
BD028	24 Hours (All Day)	24 Hours (All Day)
BD032	0700 - 1000	0700 - 1000
BM009	24 Hours (All Day)	24 Hours (All Day)
BN011	Unsigned	Unsigned
BN015	24 Hours (All Day)	24 Hours (All Day)
BT027	Unsigned	Unsigned
BT028	Unsigned	Unsigned
BT029	Unsigned	Unsigned
BT030	24 Hours (All Day)	24 Hours (All Day)
BX001	24 Hours (All Day)	24 Hours (All Day)
BX002	24 Hours (All Day)	24 Hours (All Day)
BX003	24 Hours (All Day)	24 Hours (All Day)
BX004	24 Hours (All Day)	24 Hours (All Day)
BX005	24 Hours (All Day)	24 Hours (All Day)
BX006 BX007	24 Hours (All Day) 24 Hours (All Day)	24 Hours (All Day) 24 Hours (All Day)
BX008	24 Hours (All Day)	24 Hours (All Day)
CL002	24 Hours (All Day)	24 Hours (All Day)

CL003	0700 - 1900	Not Operational
CL018	0700 - 1900	0700 - 1900
CL028	24 Hours (All Day)	24 Hours (All Day)
CL030	24 Hours (All Day)	24 Hours (All Day)
CM030	24 Hours (All Day)	24 Hours (All Day)
CM047	24 Hours (All Day)	24 Hours (All Day)
CM048	0700 - 1900	0700 - 1900
CM063	24 Hours (All Day)	24 Hours (All Day)
CM064	24 Hours (All Day)	24 Hours (All Day)
CM065	24 Hours (All Day)	24 Hours (All Day)
CW015	Unsigned	Unsigned
CW015 CW053	Unsigned 24 Hours (All Day)	Unsigned 24 Hours (All Day)
		-
CW053	24 Hours (All Day)	24 Hours (All Day)
CW053	24 Hours (All Day) 24 Hours (All Day)	24 Hours (All Day) 24 Hours (All Day)
CW053 CW055 CW056	24 Hours (All Day) 24 Hours (All Day) 24 Hours (All Day)	24 Hours (All Day) 24 Hours (All Day) 24 Hours (All Day)
CW053 CW055 CW056 CW058	24 Hours (All Day) 24 Hours (All Day) 24 Hours (All Day) 0800 - 1900	24 Hours (All Day) 24 Hours (All Day) 24 Hours (All Day) 0800 - 1900
CW053 CW055 CW056 CW058 EF004	24 Hours (All Day) 24 Hours (All Day) 24 Hours (All Day) 0800 - 1900 24 Hours (All Day)	24 Hours (All Day) 24 Hours (All Day) 24 Hours (All Day) 0800 - 1900 24 Hours (All Day)
CW053 CW055 CW056 CW058 EF004	24 Hours (All Day) 24 Hours (All Day) 24 Hours (All Day) 0800 - 1900 24 Hours (All Day) 24 Hours (All Day)	24 Hours (All Day) 24 Hours (All Day) 24 Hours (All Day) 0800 - 1900 24 Hours (All Day) 24 Hours (All Day)
CW053 CW055 CW056 CW058 EF004 EF007 EL011	24 Hours (All Day) 24 Hours (All Day) 24 Hours (All Day) 0800 - 1900 24 Hours (All Day) 24 Hours (All Day) 24 Hours (All Day)	24 Hours (All Day) 24 Hours (All Day) 24 Hours (All Day) 0800 - 1900 24 Hours (All Day) 24 Hours (All Day) 24 Hours (All Day)

EL028	24 Hours (All Day)	24 Hours (All Day)
EL041	24 Hours (All Day)	24 Hours (All Day)
GW009	24 Hours (All Day)	24 Hours (All Day)
GW011	24 Hours (All Day)	24 Hours (All Day)
GW012	24 Hours (All Day)	24 Hours (All Day)
GW019	24 Hours (All Day)	24 Hours (All Day)
GW020	24 Hours (All Day)	24 Hours (All Day)
GW021	24 Hours (All Day)	24 Hours (All Day)
GW023	24 Hours (All Day)	24 Hours (All Day)
GW026	24 Hours (All Day)	24 Hours (All Day)
HF007	24 Hours (All Day)	24 Hours (All Day)
HF008	24 Hours (All Day)	24 Hours (All Day)
HF026 HF032	24 Hours (All Day) 24 Hours (All Day)	24 Hours (All Day) 24 Hours (All Day)
HF042	24 Hours (All Day)	24 Hours (All Day)
HG013	Unsigned	Unsigned
HK021 HK069	Unsigned 24 Hours (All Day)	Unsigned 24 Hours (All Day)
HV005	1600 - 1900	1600 - 1900
HW011	24 Hours (All Day)	24 Hours (All Day)
HW016	24 Hours (All Day)	24 Hours (All Day)
HW017	24 Hours (All Day)	24 Hours (All Day)
IS058	24 Hours (All Day)	24 Hours (All Day)
KG001	24 Hours (All Day)	24 Hours (All Day)

KG002	24 Hours (All Day)	24 Hours (All Day)
LB008	24 Hours (All Day)	24 Hours (All Day)
LB010	24 Hours (All Day)	24 Hours (All Day)
LB118	24 Hours (All Day)	24 Hours (All Day)
LW006 LW027	0700 - 1000, 1600 - 1900 24 Hours (All Day)	Not Operational 24 Hours (All Day)
LW029	24 Hours (All Day)	24 Hours (All Day)
LW033	24 Hours (All Day)	24 Hours (All Day)
LW046	24 Hours (All Day)	24 Hours (All Day)
MT001	24 Hours (All Day)	24 Hours (All Day)
MT003	24 Hours (All Day)	24 Hours (All Day)
MT007	24 Hours (All Day)	24 Hours (All Day)
MT010	0700 1000 1600 1000	0700 1000 1600 1000
MT010 MT028 MT030	24 Hours (All Day) 24 Hours (All Day)	0700 - 1000, 1600 - 1900 24 Hours (All Day) 24 Hours (All Day)
MT028	24 Hours (All Day)	24 Hours (All Day)
MT028 MT030	24 Hours (All Day) 24 Hours (All Day)	24 Hours (All Day) 24 Hours (All Day)
MT028 MT030 NH003	24 Hours (All Day) 24 Hours (All Day) 24 Hours (All Day)	24 Hours (All Day) 24 Hours (All Day) 24 Hours (All Day)
MT028 MT030 NH003 NH008	24 Hours (All Day) 24 Hours (All Day) 24 Hours (All Day) 24 Hours (All Day)	24 Hours (All Day) 24 Hours (All Day) 24 Hours (All Day) 24 Hours (All Day)
MT028 MT030 NH003 NH008 NH009 NH039	24 Hours (All Day) 24 Hours (All Day) 24 Hours (All Day)  24 Hours (All Day)  24 Hours (All Day)  24 Hours (All Day)	24 Hours (All Day) 24 Hours (All Day)  24 Hours (All Day)  24 Hours (All Day)  24 Hours (All Day)  24 Hours (All Day)
MT028 MT030 NH003 NH008 NH009 NH039 NH042	24 Hours (All Day) 24 Hours (All Day) 24 Hours (All Day)  24 Hours (All Day)  24 Hours (All Day)  24 Hours (All Day)  Unsigned	24 Hours (All Day) 24 Hours (All Day)  24 Hours (All Day)  24 Hours (All Day)  24 Hours (All Day)  24 Hours (All Day)  Unsigned
MT028 MT030 NH003 NH008 NH009 NH039 NH042 RB003	24 Hours (All Day) 24 Hours (All Day) 24 Hours (All Day)  24 Hours (All Day)  24 Hours (All Day)  24 Hours (All Day)  Unsigned  24 Hours (All Day)	24 Hours (All Day) 24 Hours (All Day)  24 Hours (All Day)  24 Hours (All Day)  24 Hours (All Day)  24 Hours (All Day)  Unsigned  24 Hours (All Day)

RB007	24 Hours (All Day)	24 Hours (All Day)
ST004	24 Hours (All Day)	24 Hours (All Day)
ST006	24 Hours (All Day)	24 Hours (All Day)
SW002	24 Hours (All Day)	24 Hours (All Day)
SW056	Unsigned	Unsigned
SW082	0700 - 1000, 1600 - 1900	Not Operational
TH039 TH042	24 Hours (All Day) 24 Hours (All Day)	24 Hours (All Day) 24 Hours (All Day)
WD050	Unsigned	Unsigned
WD051	Unsigned	Unsigned
WF010	24 Hours (All Day)	24 Hours (All Day)
WF018	Unsigned	Unsigned

SUNDAY	EVENT_DAYS	COLOUR	DIRECTION
Not Operational	Not Applicable	Red	East
24 Hours (All Day)	Not Applicable	Red	East
24 Hours (All Day)	Not Applicable	Red	East
24 Hours (All Day)	Not Applicable	Red	North
24 Hours (All Day)	Not Applicable	Red	South West
Not Operational	Not Applicable	Red	South West
24 Hours (All Day)	Not Applicable	Red	South
Unsigned	Unsigned	None	South West
24 Hours (All Day)	Not Applicable	None	North West
Unsigned	Unsigned	Red	South
Unsigned	Unsigned	Red	North
Unsigned	Unsigned	Red	South West
24 Hours (All Day)	Not Applicable	Red	West
24 Hours (All Day)	Not Applicable	Red	South East South West /
24 Hours (All Day)	Not Applicable	Red	North
24 Hours (All Day)	Not Applicable	None	South West
24 Hours (All Day)	Not Applicable	None	North East
24 Hours (All Day)	Not Applicable	None	South
24 Hours (All Day) 24 Hours (All Day)	Not Applicable Not Applicable	None None	West East
24 Hours (All Day)	Not Applicable	None	East
24 Hours (All Day)	Not Applicable	None	North West

Not Operational	Not Applicable	None	East
0700 - 1900	Not Applicable	None	East
24 Hours (All Day)	Not Applicable	None	North West
24 Hours (All Day)	Not Applicable	None	West
24 Hours (All Day)	Not Applicable	Red	South East
24 Hours (All Day)	Not Applicable	Red	South West
Not Operational	Not Applicable	Red	North East
24 Hours (All Day)	Not Applicable	Red	South West
24 Hours (All Day)	Not Applicable	Red	North West
24 Hours (All Day)	Not Applicable	Red	West
Unsigned	Unsigned	None	South East
Unsigned 24 Hours (All Day)	Unsigned Not Applicable	None None	South East North East
-	-		
24 Hours (All Day)	Not Applicable	None	North East
24 Hours (All Day) 24 Hours (All Day)	Not Applicable  Not Applicable	None None	North East East
24 Hours (All Day) 24 Hours (All Day) 24 Hours (All Day)	Not Applicable  Not Applicable  Not Applicable	None None None	North East  East  South West
24 Hours (All Day) 24 Hours (All Day) 24 Hours (All Day) 0800 - 1900	Not Applicable  Not Applicable  Not Applicable  Not Applicable	None None None Red	North East  East  South West  South
24 Hours (All Day) 24 Hours (All Day) 24 Hours (All Day) 0800 - 1900 24 Hours (All Day)	Not Applicable  Not Applicable  Not Applicable  Not Applicable  Not Applicable	None None Red None	North East  East  South West  South  South
24 Hours (All Day) 24 Hours (All Day) 24 Hours (All Day) 0800 - 1900 24 Hours (All Day) 24 Hours (All Day)	Not Applicable  Not Applicable  Not Applicable  Not Applicable  Not Applicable  Not Applicable	None None Red None None	North East  East  South West  South  South  North
24 Hours (All Day) 24 Hours (All Day) 24 Hours (All Day) 0800 - 1900 24 Hours (All Day) 24 Hours (All Day) 24 Hours (All Day)	Not Applicable  Not Applicable  Not Applicable  Not Applicable  Not Applicable  Not Applicable  Not Applicable	None None Red None None Red	North East  East  South West  South  South  North  West

24 Hours (All Day)	Not Applicable	Red	South East
24 Hours (All Day)	Not Applicable	Red	North
24 Hours (All Day)	Not Applicable	Red	South East
24 Hours (All Day)	Not Applicable	Red	South East
24 Hours (All Day)	Not Applicable	Red	North West
24 Hours (All Day)	Not Applicable	Red	South East
24 Hours (All Day)	Not Applicable	Red	North West
24 Hours (All Day)	Not Applicable	None	North West
24 Hours (All Day)	Not Applicable	Red	South East
24 Hours (All Day)	Not Applicable	None	West
24 Hours (All Day)	Not Applicable	None	East
24 Hours (All Day)	Not Applicable	None	West
24 Hours (All Day) 24 Hours (All Day)	Not Applicable Not Applicable	None None	South North
24 Hours (All Day)	Not Applicable	Red	North West
Unsigned	Unsigned	Red	North
Unsigned 24 Hours (All Day)	Unsigned Not Applicable	Red Red	North East
Not Operational	Not Applicable	Red	North East
24 Hours (All Day)	Not Applicable	None	South
24 Hours (All Day)	Not Applicable	Red	South West
24 Hours (All Day)	Not Applicable	None	South
24 Hours (All Day)	Not Applicable	None	North East
24 Hours (All Day)	Not Applicable	None	East

24 Hours (All Day)	Not Applicable	None	East
24 Hours (All Day)	Not Applicable	None	South East
24 Hours (All Day)	Not Applicable	None	South East
24 Hours (All Day)	Not Applicable	None	East
Not Operational 24 Hours (All Day)	Not Applicable Not Applicable	Red None	North North West
24 Hours (All Day)	Not Applicable	Red	South East
24 Hours (All Day)	Not Applicable	Red	South
24 Hours (All Day)	Not Applicable	None	South
24 Hours (All Day)	Not Applicable	Red	South
24 Hours (All Day)	Not Applicable	Red	North East
24 Hours (All Day)	Not Applicable	Red	North West
_ : : : : : : : : : : : : : : : : : : :		rtou	1101111 11001
Not Operational 24 Hours (All Day) 24 Hours (All Day)	Not Applicable Not Applicable Not Operational	None None Red	West East / West North
Not Operational 24 Hours (All Day)	Not Applicable Not Applicable	None None	West East / West
Not Operational 24 Hours (All Day) 24 Hours (All Day)	Not Applicable Not Applicable Not Operational	None None Red	West East / West North
Not Operational 24 Hours (All Day) 24 Hours (All Day) 24 Hours (All Day)	Not Applicable Not Applicable Not Operational Not Applicable	None None Red None	West East / West North North West
Not Operational 24 Hours (All Day) 24 Hours (All Day) 24 Hours (All Day) 24 Hours (All Day)	Not Applicable Not Applicable Not Operational Not Applicable Not Applicable	None None Red None	West East / West North North West North West
Not Operational 24 Hours (All Day) 24 Hours (All Day)  24 Hours (All Day)  24 Hours (All Day)  24 Hours (All Day)  24 Hours (All Day)	Not Applicable Not Applicable Not Operational Not Applicable Not Applicable Not Applicable Not Applicable	None None Red None Red None	West East / West North  North West  North West  South East  South
Not Operational 24 Hours (All Day) 24 Hours (All Day)  24 Hours (All Day)  24 Hours (All Day)  24 Hours (All Day)  24 Hours (All Day)  Unsigned	Not Applicable Not Applicable Not Operational Not Applicable	None None Red None Red None None	West East / West North  North West  North West  South East South West
Not Operational 24 Hours (All Day) 24 Hours (All Day)  24 Hours (All Day)  24 Hours (All Day)  24 Hours (All Day)  24 Hours (All Day)  Unsigned  24 Hours (All Day)	Not Applicable Not Applicable Not Operational Not Applicable	None None Red None Red None Red Red Red None None	West East / West North  North West  North West  South East South West  North East

24 Hours (All Day)	Not Applicable	Red	South
24 Hours (All Day)	Not Applicable	Red	North West
24 Hours (All Day)	Not Applicable	Red	South
24 Hours (All Day)	Not Applicable	None	North
Unsigned	Unsigned	Red	North
Not Operational	Not Applicable	None	South East
24 Hours (All Day) 24 Hours (All Day)	Not Applicable Not Applicable	Red Unknown	North East / West
Unsigned	Unsigned	Red	South West
Unsigned	Unsigned	Red	North East
24 Hours (All Day)	Not Applicable	Red	West
Unsigned	Not Applicable	None	South West

CARRIAGEWAY_LOCATION	BUS_LANE_TYPE	ROAD_TYPE
Nearside	With flow	Borough (SRN)
Centre	Bus Gate	Borough
Centre	Buses only	Borough
Centre	Bus Gate	Borough (SRN)
Nearside	Contra flow / Gate	Borough (SRN)
Nearside	With flow	Borough (SRN)
Offside	Bus Gate	Borough
Offside	With flow	Borough
Centre	Two way gate	Borough
Nearside	With flow	Borough
Nearside	With flow	Borough
Nearside	With flow	Borough
Nearside	Contra flow	Borough
Nearside	Bus Gate	Borough
Nearside	Bus Station	Borough
Nearside Nearside	Bus Station Bus Station	Borough Borough
Nearside	Buses only	Borough
Nearside	With flow	Borough (SRN)

Nearside Nearside Nearside	With flow With flow Contra flow	Borough (SRN) Borough (SRN) Borough (SRN)
Full carriageway Centre Nearside	With flow Bus Gate With flow / Gate	Borough Borough (SRN) Borough (SRN)
Nearside	With flow	Borough (SRN) Borough
Nearside Nearside	Contra flow With flow	(SRN) Borough (SRN)
Nearside Nearside	With flow	Borough (SRN) Borough (SRN)
Nearside	Bus Gate	Borough (SRN)
Nearside Nearside Nearside	Bus Gate Contra flow With flow	Borough (SRN) Borough (SRN) Borough (SRN)
Centre	Two way gate	Borough
Full carriageway	Bus Gate	Borough Borough
Offside Segregated carriageway	With flow Bus Gate	(SRN) Borough (SRN)
Centre	Two way gate	Borough
Centre	Two way gate	Borough

Centre	Two way gate	Borough
Nearside	Bus Gate	Borough
Nearside	Bus Gate	Borough
Centre	Buses only	Borough
Nearside	Bus Gate	Borough
Nearside	Bus Gate	Borough
Nearside	Bus Gate	Borough
Nearside	Buses only	Borough
Nearside	Two way	Borough
Nearside	With flow	Borough Borough
Nearside	Bus Gate	(SRN) Borough
Nearside	Bus Gate	(SRN) Borough
Nearside Segregated carriageway	Bus Gate Bus Gate	(SRN) Borough
Centre	Two way gate	Borough Borough
Nearside	With flow	(SRN)
Nearside Centre	With flow Two way gate	Borough Borough Borough
Nearside	With flow	(SRN) Borough
Offside	With flow	(SRN)
Nearside	With flow	Borough
Nearside	Contra flow	Borough
Offside	With flow	Borough
Nearside	Bus Gate	Borough

Nearside	Bus Gate	Borough Borough
Nearside	Bus Gate	(SRN) Borough
Nearside	With flow	(SRN)
Full carriageway	With flow	Borough
Nearside Centre	With flow Two way	Borough Borough
Centre	Two way	Borough
Offside	Contra flow	Borough
Nearside	Bus Gate	Borough
Nearside	Pre-signal gate	Borough
Centre	Bus Gate	Borough
Offside	Bus Gate	Borough Borough
Centre Nearside Segregated carriageway	Bus Gate Two way Contra flow / Gate	(SRN) Borough Borough
Nearside	With flow	(SRN)
Segregated carriageway	Bus Gate	Borough (SRN)
Segregated carriageway	Bus Gate	Borough (SRN)
Segregated carriageway Nearside	Offside / Gate With flow	Borough Borough
Centre	Bus Gate	Borough
Nearside	With flow	Borough
Nearside	With flow	Borough (SRN) Borough
Centre	With flow	(SRN)

Nearside	With flow	Borough
Centre	Two way gate	Borough
Offside	With flow	Borough
Centre	Bus Gate	Borough (SRN)
Nearside	With flow	Borough
Nearside	With flow	Borough
Offside Full carriageway	Contra flow Two way gate	Borough Borough
Nearside	With flow	Borough
Nearside	With flow	Borough
Centre	With flow	Borough
Nearside	With flow	Borough

COMMENTS

**FINISH** 

3.5m east of the boundary of 205/207 High Road

Two way The western kerb line of Penwick Road

16m west of the boundary of 159/161

Bastable Avenue

The south eastern kerb line of London

Road

12m east of the western wall of the

Superstore

6m north east of the boundary of 36 Faircross Parade/212 to 216 Longbridge

Road

3m north of the boundary of 37/39 Rafford

Way

5m north east of the south western wall of

West Hendon Broadway

1.5m north west of the boundary of 2/3

Mallard Close

71m south west of the northern wall of

Thunder House

23m north of the northern wall of Lightning

House

25m east of the eastern kerb line of

Coronation Road

13m east of the eastern kerb line of

Rainsford Road

0.5m east of the eastern boundary of 43

Bexley Road

4.5m west of the boundary of 202/204

Slade Green Road

42m south-west of the boundary on 3/5

Crayford Way

25.5m north-east of the north-eastern

boundary of No 37 Waterside

The junction with Market Place

5m north of the rear wall of 4 to 5 Market

Place

The junction with Arnsberg Way

33m east of the eastern kerb-line of Erith

High Street

57.5m west of the boundary of City Temple/26 to 30 Holborn Viaduct

Also on Cambridge Road

To avoid width restriction

Two way

The boundary of 89/90 to 94 Fleet Street 20m west of the eastern wall of 1 Old Change Court 12.7m north west of W boundary of 27 Great Tower Street

One way buses only - two directional for cycles only

Junction with Minories
0.5m south east of the north western wall of
4 Eversholt Street
18m south west of the boundary of 55/57
Theobald"s Road
19.5m north east of the south western wall
of 84 Theobald"s Road

3m east of the boundary of 34/36 New Oxford Street

5.5m north of the boundary of 12 to 18/20 Bloomsbury Street

3m east of the western wall of Castlewood House 3m south east of the boundary of 270/274 Harrow Road

The southern kerb line of Duncannon Street

4m west of the western wall of 66 Cockspur Street

11.5m south west of the boundary of 11/13 Shaftesbury Avenue

29m north of the northern kerb line of Oxford Street

45m south of the boundary of 124/126

Newbury Avenue

The northern kerb line of the lane through the island at the junction of Church Street

and Little Park Gardens

17.5m east of the boundary of 216/218

**Uxbridge Road** 

6.5m west of the western kerb line of

Grrenford Road

38m north east of the boundary of 129/131

Eastcote Lane

59m south east of the boundary of 61/63

Belvue Road

To avoid width restriction

To allow buses to U turn

14.5m south east of the boundary of 89/91 Currey Road

85m north of the northern kerb line of Park Royal Road

1m east of the eastern wall of 400 Shooters Hill Road

The north-western kerb-line of Woolwich Road

Outside Number 6 Charlton Church Lane

The boundary of 1/3 Kidbrooke Way 16m south-east of the boundary of 1/3 Kidbrooke Way

47m north west of the southern wall of 19

Westerdale Road

14m west of the western kerb line of

Peartree Way

Junction with Access Rd (YET TO BE

NAMED)

9m east of the eastern wall of Shepherd"s

**Bush Station** 

48m east of the boundary of 47/48

Shepherd"s Bush Green

8m south west of the south western wall of

St Paul"s (C of E) Primary School

The southern kerb line of Talgarth Road 11m south east of the boundary of 99/1010

Peterborough Road

34m north of the boundary of 17/18 High

Road

10m north of the boundary of 43/44

Kennington Green

Gate to avoid width restrcition 3m east of the boundary of 1/3 Crossway

4m north east of the boundary of 30/32

London Road

7m south of the boundary of 2/3 Manor

8.5m west of the boundary of 8/9 Warwick

Parade

The boundary of 54/56 High Street

FOR USE OF OUT OF SERVICE BUSES **BUSES ONLY** 

5M South of Swimming Pool Service road 74.5m east of the boundary of 33/35 **Hunters Road** 

includes bus gate to A102

To avoid width restriction

19m west of the southern kerb line of Cox Lane 37m south east of the boundary of 133 to Used by buses doing u-turn 155/157 to 183 Waterloo Road 5m north west of the north western wall of Cornwall House **BUSES ONLY** Mepham Street Jct with Tenison Way 8m north of the boundary of 181/183 Sydenham Hill The boundary of 69/98 Manor Park To allow buses through width restriction 2m south-east of the boundary of 67/69 To allow buses through width restriction Tranquil Vale The northern boundary of 199 Lewisham High Street 4m south of the boundary of 51/53 Pepys 25m south of the boundary of 2/4 Durnsford Avenue 9m north east of the boundary of 1/2 The Pavement 6m south east of the boundary of 35/37 Hartfield Road 2m west of the boundary of 238/240 Merton High Street : St Marks Lane J/W/ Holborn Way 2 WAY BUS LANE Junction with A236 5m north west of the north western kerb line of Wouldham Road 12.5m south east of the north western kerb line of the south western off slip from Newham Way Under the flyover of the Newham Way 8m north west of the south eastern kerb line of the north eastern off slip from Newham Under the flyover of the Newham Way Way 69m south of the northern kerb line of Hitchcock Lane 68m East of Leamount Road 1m south west of the boundary of 93/95 Longwood Gardens 22m south east of the south eastern kerb line of Ilford Hill 10m north east of the south western wall of 71 Ilford Hill

The boundary of 79/81 llford Hill

TWO WAY BUS LANE

8m north of the northern kerb line of Clements Lane 36.5m north east of the boundary of 28/30 Kimpton Road

Bus only segregated lay-bys

The boundary of 12/14 Throwley Way 62m north of the northern kerb line of Farquhar Road 11m north of the northern kerb line of America Street

48m North of Junction with A212
The north-western kerbline of Westferry
Road
43m w of the w kerbline of Newport Ave
82.5m north east of the north eastern kerb
line of Openview
52.5m north east of the north eastern kerb
line of Openview
11m East of exit to Walthamstow bus
station

3m South of Apposite the North Kerbline of Salcombe Road

**BUS LANE UNSIGNED** 

START	LENGTH	BOROUGH
1m east of the boundary of 138/140 High Road / Outside 153 High Rd 22m west of the western kerb line of	264	Barking & Dagenham
Penwick Road	22	Barking & Dagenham
16m east of the boundary of 155/157 Bastable Avenue 1.5m north of the boundary of 26/28 North	59	Barking & Dagenham
Street	69	Barking & Dagenham
The boundary of 24/26 Cambridge Road	734	Barking & Dagenham
2m south west of the boundary of 332 to 336/338 to 342 Longbridge Road 1.5m north of the boundary of 49/51	438	Barking & Dagenham
Rafford Way	60	Bromley
1.5m north east of the boundary of 14/16 Station Road 1.5m north west of the boundary of 6/7	82	Barnet
Mallard Close  23m north of the northern wall of Lightning	22	Barnet
House 73m south west of the northern wall of	163	Brent
Thunder House 8m south of the northern wall of Coniston	165	Brent
House	245	Brent
The boundary of 300/302 Twyford Abbey Road	166	Brent
2.5m east of the boundary of 45/45a Bexley Road	27	Bexley
2m north of the boundary of 14/16 Hazel Road	38	Bexley
10.5m south-west of the boundary on 3/5 Crayford Way	31	Bexley
11.5m north-east of the north-eastern boundary of No 37 Waterside	14	Bexley
The rear wall of No 15 Market Place	28	Bexley
The junction with Geddes Place		Bexley
The junction with Geddes Place 7m east of the eastern kerb-line of Erith	64	Bexley
High Street	26	Bexley
42.5m east of the boundary of City Temple/26 to 30 Holborn Viaduct	99	City of London

9m west of the boundary of 47/49 Fleet Street	264 City of London
4m east of the north western wall of 5 to 14 St Paul"s Church Yard	158 City of London
7.2m north west of kerb line of junction of	136 City of London
Great Tower Street and Byward Street	41 City of London
Junction with Mansell Street  5.5m north west of the south eastern wall of	85 City of London
8 to 14 Eversholt Street	16 Camden
5m north east of the boundary of 27/29 Theobald"s Road	102 Camden
20m south west of the eastern wall of 128 Theobald"s Road	173 Camden
1m east of the eastern wall of 69 to 73	
Theobald"s Road 25m south east of the north western wall of	506 Camden
235 Bloomsbury Street (Bloomsbury Central Baptist Church)	156 Camden
12m west of the north eastern wall of 21 to 31 New Oxford Street	324 Camden
5m north west of the northern wall of 1 to 33 Langley House	176 Westminster
12m south west of the eastern kerb line of Trafalgar Square	137 Westminster
16m wast of the boundary of 14 to 16/17 to	
16m west of the boundary of 14 to 16/17 to 19 Cockspur Street	134 Westminster
13m south west of the southern kerb line of Denman Street	57 Westminster
4m south east of the boundary of 64/66 Baker Street	575 Westminster
15m south of the boundary of 124/126 Newbury Avenue	30 Enfield
The southern kerb line of the lane through	
the island at the junction of Church Street and Little Park Gardens	8 Enfield
102m east of the boundary of 216/218 Uxbridge Road	83 Ealing
37.5m west of the western kerb line of Grrenford Road	31 Ealing
2.5m south west of the boundary of 129/131 Eastcote Lane	40 Ealing
20m south east of the boundary of 61/63 Belvue Road	39 Ealing

12m north west of the boundary of 97/99 Currey Road	51	Ealing
8m north of the northern kerb line of Park Royal Road	77	Ealing
13m south-east of the south-western wall of Roberts House	39	Greenwich
2m north of the north-western wall of Unit 1/2 Charlton Gate Business Park	182	Greenwich
1m north-west of the south-eastern wall of 2 to 8 Barney Close	89	Greenwich
28m north of the boundary of 147/149 Kidbrooke Park Road 15.5m north-west of the boundary of 1/3	45	Greenwich
Kidbrooke Way 7.5m south-east of the southern wall of 19	30	Greenwich
Westerdale Road  1.5m south-east of the south eastern kerb	54	Greenwich
line of Edmund Halley Way	1701	Greenwich
18M West of Anchor & Hope lane 14.5m east of the boundary of 54/56		Greenwich Hammersmith &
Uxbridge Road  3m west of the western kerb line of Rockley		Fulham Hammersmith &
Road  1m south west of the eastern wall of  Landmark House		Fulham Hammersmith & Fulham
The boundary of 36/38 Fulham Palace 34m south east of the boundary of 99/1010	_	Hammersmith & Hammersmith &
Peterborough Road	22	Fulham
The boundary of 12/12a to 12d High Road 12m north of the boundary of 45/46	72	Haringey
Kennington Green	23	Islington
The boundary of 9/11 Crossway 0.5m south west of the boundary of Dan	25	Hackney
Court and Heybridge Court 8m north of the boundary of 186/188	259	Havering
Station Road 22m north east of the boundary of 3/4	82	Harrow
Warwick Parade The south west kerb line of George Gange	55	Harrow
Way 32M North of J/W Vorley St and Mac		Harrow
Donald Rd 53.5m east of the boundary of 33/35		Islington
Hunters Road	20	Kingston upon Thames

From the southern kerb line of Cox Lane	19 Kingston upon Thames
11m south east of the boundary of 133 to 155/157 to 183 Waterloo Road	25 Lambeth
69m south east of the south eastern kerb line of Victoria Embankment Mepham Street Jct with Mepham Street	475 Lambeth
north spur  13m south of the southern wall of 1 to 42	43 Lambeth
Bromleigh Court	154 Lewisham
The boundary of 102/104 Manor Park	18 Lewisham
13m north-west of the boundary of 73/75	
Tranquil Vale	44 Lewisham
5m north-east of the boundary of 149/151	
Lewisham High Street  2m north of the boundary of 47/49 Pepys	168 Lewisham
Road	19 Lewisham
3m south of the boundary of 24/26	re zemenam
Durnsford Avenue	80 Merton
7m south west of the boundary of 7/8 The	
Pavement	41 Merton
6m north west of the boundary of 41 to	
47/55 Hartfield Road	48 Merton
1m west of the boundary of 220/222 Merton	
High Street	53 Merton
W kerb of back entrance of Morrison	47 Merton
Raleigh Gardens juct with Raleigh Gardens	273 Merton
37.5m north west of the north western wall	
of The Sphere	86 Newham
9m north west of the south eastern kerb line	
of the south western on slip to Newham	
Way	27 Newham
10.5m south east of the north western kerb	
line of the north eastern on slip to Newham	0-11
Way	27 Newham
29.5m south of the northern kerb line of	00 No. 1 and
Hitchcock Lane	39 Newham
Junction with Silvertown	540 Newham
15m south west of the boundary of 89/91	24 Dadbridge
Longwood Gardens  3.5m south west of the north western kerb	34 Redbridge
line of Roden Street	84 Redbridge
4m north east of the north eastern kerb line	04 Nedbridge
of Prior Road	101 Redbridge
7m north east of the south western wall of	TOT Readinage
71 Ilford Hill	57 Redbridge
	or readinage

2.5m south of the south eastern kerb line of	
High Road	78 Redbridge
17m north east of the boundary of 28/30	
Kimpton Road	22 Sutton
2m north of the boundary of 46 to 51/52 to	
57 Throwley Way	576 Sutton
33.5m north of the northern kerb line of	
Farquhar Road	28 Southwark
2m north of the boundary of 66/68	
Southwark Bridge Road	133 Southwark
Northern kerb to entrance of no 14	
Sydenham Hill	273 Southwark
The south-eastern kerbline of Limehouse	
Causeway	40 Tower Hamlets
14m west of the w kerbline of Newport Ave	32 Tower Hamlets
114m north east of the north eastern kerb	
line of Openview	31 Wandsworth
20m north east of the north eastern kerb	
line of Openview	32 Wandsworth
28M West of Selborne Road J/W Hoe	
Street	69 Waltham Forest
2m North of party wall of 390/392 Lea	
Bridge Road	106 Waltham Forest

# ROAD\_NAME

# **ROUTES**

High Road	86, 62, N86, 362
Bastable Avenue	EL2
Bastable Avenue	EL1, EL2
North Street	
London Road	N15, 368, 387, 238, 366, 169, 62, 5, 287
Longbridge Road Kentish Way	N15, 387, 5, 62 367, 119, 246, 320, 352, N3, 336, 358, 638, 138, 314, 126, 162, 208, 261, 146, 61
Station Road	183, 83, 653, N5
Netherlands Road	383
Rainsford Road	
Rainsford Road	
Rainsford Road	
Twyford Abbey Road	224
Fraser Road	99
Hazel Road	99
Crayford Way	428
Crayford Way	428 N89, 422, B16, 401, B11, 89, 229, B12, 96,
Geddes Place	492 N89, N21, 422, 132, 486, B15, B16, 401,
Market Place Market Place	B11, B13, 269, 89, B14, 229, B12, 96, 492 N89, 422, B16, B11, 89, 229, 99, 96, 492
Pier Road	N89, 602, 229, 99, B12, 428
Holborn Viaduct	N242, 25, N25, 46, 521, 8, N8

Fleet Street St Paul"s Churchyard	23, 11, 76, 26, N26, 15, N15, N11, 172, N551, N199, N89, N21 N11, 23, 11, 17, 76, 26, N26, 15, N551, N199, N21, N15	
Great Tower Street	15, N15	
Shorter Street	15	
Eversholt Street	N5, N20, 168, N253, 253	
Theobald"s Road	N35, N19, 19, 38, 243, N38, N41, 55, N55	
Theobald"s Road	N35, N19, 19, 38, 243, N38, N41, 55, N55 N242, 1, N171, 8, 55, N8, N55, N1, N207,	
Bloomsbury Way / Vernon Place / Theobald"s Road	N98, N35, 98, N19, 19, 38, 242, N38, N41, N68, 171, N25	
Bloomsbury Street	14, 134, 390, N29, N73, 14, N5, N20, 24, 73, 29, N253, N279 7, N98, N35, 98, N19, 19, 73, N25, N242, N7, 38, 390, N242, N73, N38, N41, N68, 1,	
New Oxford Street	N171, 25, 8, 5, N207	
Harrow Road Strand	N18, 18, 36 N9, 9, 87, N87, N11, N44, N155, 11, 6, 91 N91, N26, 15, N551, N15, 139 N550, N3, N136, N551, 139, N9, N18, 9, N97, 23, 88, 159, 3, 12, N109, N113, 6,	
Cockspur Street	N52, 139, 15, 453	
Shaftesbury Avenue	14, N19, 19, 38, N38 N113, 274, 30, 13, 189, N74, 74, 2, 113,	
Baker Street	139	
Newbury Avenue	491	
Church Street	317, 329, N29, 192	
Uxbridge Road	282, 92	
Uxbridge Road	195, 427, 207, 607, N207	
Eastcote Lane	395	

E10

Belvue Road

Currey Road	395
Victoria Road	440
Baker Road	386, 486, 244, 178, 161
Anchor and Hope Lane	472, 486
Charlton Church Lane	486
Kidbrooke Park Road	132, 178, 286
Kidbrooke Park Road	132, 178, 286
Westcombe Hill	108, 422, 286
West Parkway / Southern Way	129, 108, 188, 472, 132, 422, 486, 161
Bugsby's Way	472, 486
Uxbridge Road	207, 237, 607, 94, N207, 260, 295, 148, N72
Shepherd"s Bush Green	295, 148, 207, 237, 607, 94, N207, 95, 283, 72, N72, 220, 260
Hammersmith Bridge Road Fulham Palace Road	283, 533 190, N97, N33, N11, N72, 220, 295, 211
Peterborough Road	424
High Road	221, 232, 141, 184, 144, W4, 121, 329, N29, N91
Newington Green Crossway	72, 141, 341, 476, N73, 236
London Road	86, N86, 686
Station Road	140, 640, 258, 186, 340, N18
Belmont Circle	H19, 186
High Street	140, H9, H10, 640, 182, 258, 186, 340, N18
Macdonald Road	0XX
Hunters Road	K2

Hunters Road K2

X68, N68, 176, 168, N68, 68, 171, 1, N171,

Waterloo Road 172, 188, N1

59, X68, N68, 168, 76, 341, 4, 243, 26, 176, 68, 1, N343, 172, 188, N1, 130

Waterloo Bridge 176, 68, , 1, N343, 172, 188, N1, 139,

Mepham Street (North Spur) 243

Sydenham Hill N63, 363

Manor Park 273

Tranquil Vale

136, 284, 181, N199, 284, 108, 208, 21,

185, P4, 436, 484, 47, 75, N136, 931, 54,

Lewisham High Street 199, 225, 122

Pepys Road N343, 343

Durnsford Avenue 156, N87

Worple Road 163, 131, 164, 57, N87, 493, 219

Hartfield Road 219, 163, 131, 164, 57, 156, N87, 200, 93

Merton High Street 655, 219, 131, 152, 57, 219, N155 St Marks Road 152, 200, 201, 264, 2801, N44

London Road TBC

Silvertown Way 541, 474

Woolwich Manor Way 474, 101, 300, 173

Woolwich Manor Way 474, 101, 300, 173

Montfichet Road 108, 308, 339, 97, N205

Barking Road 309, 115

Longwood Gardens 462

Chapel Road 147, 25, W19, 396, 86, N86, 296, N25

169, N86, 86, 296, N25, 396, EL2, EL1,

Ilford Hill 147, 25, W19

Ilford Hill 147, 25, W19, 169, EL2, EL1, 86, N86, N25

147, 25, 123, 167, W19, 179, 667, 366, , 169, 396, 145, 462, 679, 86, 150, EL1, EL2,

Chapel Road 128, N86, 296, 3, N25

Kimpton Road S3

613, \$3, 213, 420, 470, 413, 151, 164, 280,

Throwley Way 407, S1, 80, S4, N44

3, N137, 322, 410, 157, N63, 363, 227, N2,

Crystal Palace Parade 417, 450, N3, 931, 202, 122, 356

Southwark Bridge Road 344

Sydenham Hill 202, 363, N63

Trinidad Street D3, N550, 135, 277, D7

Aspen Way D3, N277

Burntwood Lane G1, 690

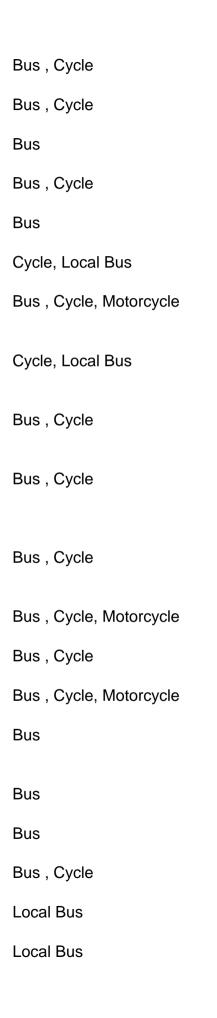
Burntwood Lane G1, 690

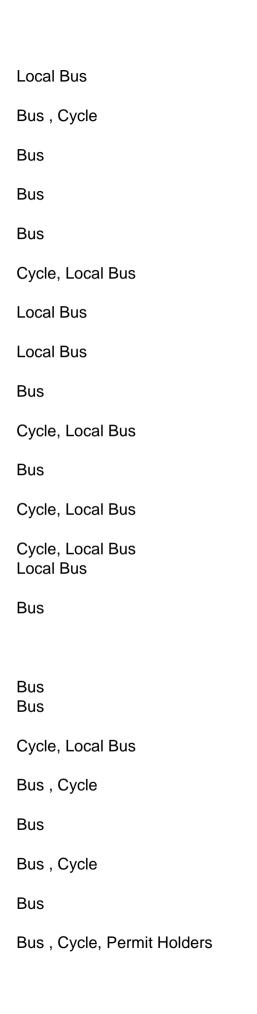
W11, 34, N38, 48, N26, 230, 97, 675, W12,

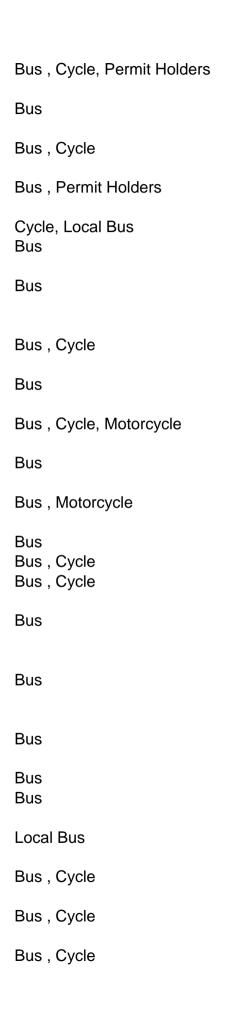
Selborne Road 212, W15, 257, 275, 215, 20, W19, 69, 357

Lea Bridge Road 48, 55, 56, N38, N55

Cycle, Local Bus
Bus
Bus
Bus
Bus
Local Bus Bus
Bus , Cycle
Local Bus
Bus , Cycle
Bus , Cycle
Bus
Bus
Bus
Bus
Bus Bus
Bus , Cycle
Cycle, Local Bus







Bus , Cycle
Bus
Bus , Cycle
Bus
Bus
Bus , Cycle
Bus Bus , Cycle, Motorcycle
Bus
Bus

# DATE\_REMOVED

Financial Year	Permits Applications Received	Permits Issued
2012-13	31595	21473
2013-14	44168	32471
2014-15	45372	32005
2015-16	43488	33947
2016-17	47951	33939
2017-18	41361	29972
2018-19	30390	22460
2019-20 *	25905	19897

<sup>\*</sup> Year to date up to 13 Feb 2020

Financial Year	Proposed Duration (Days)	Agreed Duration (Days)	Duration Saved (Days)
2015/16	4940	3088	1878
2016/17	5822	4487	1679
2017/18	5077	4541	830
2018/19	6310	5286	1317
Total	22149	17402	5704



# **Community Resolutions for Drug Possession Offences**

### from 01/01/2015 to 31/12/2019

Protective Marking	OFFICIAL
Ad-Hoc Reference Number	19201
MQ Ref Number	2020 0717
Summary	Community Resolutions for Drug Possession Offences for the period from 01/01/2015 to 31/12/2019
Creating Branch / Directorate	MetHQ - Information and Insight
Date Created	14/02/20
Review Date	13/02/21

# This report uses LIVE DATA extracted from: CRIS MIS

Date Live data was extracted: 13/02/2020

The data in this report reflects live data which may be subject to small changes over time



#### Notes

Data was extraced from CRIS MIS on 13/02/2020 for the period from 01/01/2015 to 31/12/2019. Data is live and subject to change as records are updated with the details of ongoing investigations.

Data is a count of Drug Possession Offences with the following Home Office Classification codes:

- 092/50 Having possession of a controlled drug: Class A Cocaine.
- 092/51 Having possession of a controlled drug: Class A Heroin.
- 092/52 Having possession of a controlled drug: Class A LSD.
- 092/53 Having possession of a controlled drug: Class A MDMA.
- 092/54 Having possession of a controlled drug: Class A Crack.
- 092/55 Having possession of a controlled drug: Class A Methadone.
- 092/59 Having possession of a controlled drug: Class A Other.
- 092/61 Having possession of a controlled drug: Class B Cannabis and cannabis resin / Cannabinol / Cannabinol
- 092/62 Having possession of a controlled drug: Class B Synthetic cannabinoid agonists
- 092/63 Having possession of a controlled drug: Class B Mephedrone & other cathinone derivatives
- 092/65 Having possession of a controlled drug: Class B Other.
- 092/66 Having possession of a controlled drug: Class C Cannabis.
- 092/67 Having possession of a controlled drug: Class C Anabolic Steroids.
- 092/68 Having possession of a controlled drug: Class C Other.
- 092/69 Having possession of a controlled drug: Class Unspecified.
- 093/47 Possess a psychoactive substance in a custodial institution
- 093/67 Having possession of a controlled drug: Class A Crystal Meths.
- 093/69 Having possession of a controlled drug: Class C Gamma-butyrolactone (GBL) and 1,4-butanediol (1,4-BD)
- 093/70 Having possession of a controlled drug: Class C Piperazines (including BZP)
- 093/71 Having possession of a controlled drug: Class C GHB.
- 093/72 Having possession of a controlled drug: Class C Ketamine.
- 093/74 Possession of Controlled Drugs (excluding Cannabis) Class C Khat

Data was limited to include only the offences that had outcome listed as "Community Resolution".

Police forces in the United Kingdom are routinely required to provide crime statistics to government bodies and the recording criteria is set nationally. However, the systems used for recording these figures are not generic, nor are the procedures used locally in capturing the crime data. It should be noted that for these reasons this force's response to your questions should not be used for comparison purposes with any other response you may receive.



**IMPORTANT:** Please ensure that the Notes Page is read in conjunction with the data in this report to ensure that it is interpreted correctly.

#### Community Resolutions for Drug Possession Offences for the period from 01/01/2015 to 31/12/2019

Drug class	Drug	2018	2019
	Cocaine	45	62
	Crack	1	4
	Crystal Meth	0	1
Α	Heroin	9	6
A	LSD	1	1
	MDMA	23	8
	Methadone	1	1
	Other Class A	8	5
	Cannabis	10,215	14,267
В	Other Class B	12	13
	Synthetic cannabinoid receptor agonists	11	6
	Anabolic steroids	1	0
	GHB	0	1
С	Ketamine	7	6
	Khat	23	11
	Other Class C	13	9
Unspecified	Unspecified	0	1
<b>Grand Total</b>		10,370	14,402

Police forces in the United Kingdom are routinely required to provide crime statistics to government bodies and the recording criteria is set nationally. However, the systems used for recording these figures are not generic, nor are the procedures used locally in capturing the crime data. It should be noted that for these reasons this force's response to your questions should not be used for comparison purposes with any other response you may receive.